DRAFT

Public Review Draft February 2024

HIGH POINT 2045 COMPREHENSIVE PLAN

OUR VISION pg 17

OUR GROWTH FRAMEWORK pg 29

OUR WAY FORWARD pg 57









Public Review Draft February 2024

DRAFT



LETTER FROM THE MAYOR

Thanks to all our residents and community partners who participated and contributed to this very important plan for our future. High Point's vision is deeply rooted in our community's values. This vision articulates our future but does not necessarily determine it. This vision only becomes reality when we are willing to make choices that will bring it to fruition. This is High Point's 2045 Comprehensive Plan.

While the primary purpose of the Comprehensive Plan was to map our city's future, it served an equally important purpose: It created important community dialogue. Through this dialogue, we collectively produced our core values as a community. We committed to being inclusive, entrepreneurial and creative. We will cultivate a sense of community and unity. We will strengthen the sense of place and economic vitality of our downtown and connect our community through our places and our means of getting to those places.

High Point, join me and our City Council in committing to doing what matters. We will be aspirational, but our path forward will also be a manageable one. Let's grow together and continue to build a community that will inspire creativity and hope for the next generation.

Cyril Jefferson

Mayor





LETTER FROM **THE CITY MANAGER**

The voice of our community is intricately woven into the content of this plan to help our City Council and staff set a general direction for policymaking and investment for the next decade or more. Comprehensive plans take the vision, dreams and hopes of our residents and connect them with solid planning principles to provide communities with strategic direction on the things they deem important. The community's plan creates a stronger, more sustainable and vibrant High Point.

How we commit resources shapes regulations and policies and decides how the 2045 Comprehensive Plan is implemented and more importantly will shape how High Point develops over the next 20 years. Our vision should be far-reaching yet realistic. It should reflect community voices and highlight the things that matter most. This plan:

- 1. Works to include all voices
- 2. Sets standards that will move us forward
- 3. Builds and celebrates our identity

High Point's strength comes from its people. By 2045, High Point is likely to see 26,000 new residents that will occupy more than 10,000 new households. We want a community where each person has the opportunity to thrive and participate fully to the positive growth of High Point. Our growth framework includes higher-density mixed-use activity centers that will concentrate new development into a much smaller geographic footprint. The areas outside of the activity centers will be guided by place types that convey both land use and character. Open space preservation will ensure that land will be there for future generations to enjoy, and high-quality urban design will help to create an urban form that all of our residents can enjoy.

The 2045 Comprehensive Plan serves as an umbrella for all other planning and policy recommendations that relate to physical development in the public and private realms. Our collective actions as residents, business owners, investors, developers, and creatives will help us to forge this path together. Our staff team is so excited to begin this journey with you.

Susha Jugan Ford

Tasha Logan Ford

City Manager

DRAFT

City Council

Cyril Jefferson, Mayor

Amanda Cook, *Member At Large*

Britt Moore, Member At Large

Vickie McKiver, Ward 1

Tyrone Johnson, Ward 2

Monica Peters, Ward 3

Patrick Harman, Ward 4

Tim Andrew, Ward 5

Michael Holmes, Ward 6 (Mayor Pro-Tem)

Jay Wagner, (former Mayor)

Wesley Hudson (former member)

Victor Jones (former member)

Chris Williams (former member)

Planning & Zoning Commission

Tom Kirkman, Chair

Steve Galanti

Thad Juszczak

Mark Morgan

Joan Swift

Terry Venable

Mark Walsh

Ray Wheatley

Angela Jimenez (former member)

Alex Moore (former member)

Steering Committee

Alexandra Arpajian, High Point Arts Council

Joe Blosser, Congdon Family Foundation

Phyllis Bridges, Yalik's African American Art & Cultural Movement

Loren Hill, Carolina Core Regional Economic Development

Frederick Hoffman, Guilford County Schools - Fairview Elementary **Curtis Holloman,** Foundation for a Healthy High Point

Amanda Hufford, Context Design Studio

Quineece Huntley, Business High Point - Chamber of Commerce

Jazlyn A Ibarra, Sedia Systems, Inc.

Thomas Jarrell, Oakdale Commercial Properties

Dave Nissen, Paddled South Brewing

Alicia O'Brien, West End Neighborhood Association

Letteria Pagan, VP Remodeling LLC

Michael Qubein, High Point University

Tu Sen, 98 Asian Bistro

Bernita Sims, Welfare Reform Liaison Project, Inc.

Christi Spangle, Barbour Spangle Design

Judy Stalder, TREBIC

Tom Terrell, Fox Rothschild LLP

Frank Thomas, Mt. Zion Baptist Church

Patrick Watterson, Bethany Medical

Jessica Wynn, High Point Market Authority

Erica Yochim, Allen Tate Realtors

Stakeholder Focus Group Participants

John Bencini, Pinnacle Bank

Benjamin Briggs, *Preservation NC*

Jim Bronnert, Oakview Neighborhood Association

Melody Burnett, Visit High Point

Sharon Cass, Atrium Health Wake Forest Baptist

Glenn Chavis, Local Historian/ Author

Anthony Clarke, Guilford Technical Community College

Rachel Moss Collins, Business High Point-Chamber of Commerce

Brandi Crumley, The Blooming Board

Robin Davis, NC Wildlife Federation/Native Plant Society

Jeremy Fennema, High Point Historic Preservation Commission

Pete Fisch, High Point Rockers

Laura Godinez-Arce, Latino Family Center

Jim Grdich, Blue Ridge Companies

Carol Gregg, Red Egg/High Point by Design

James Hoekstra, Atrium Health Wake Forest Baptist

Chris Ilderton, Ilderton Chrysler, Dodge, Jeep & Ram

Steve Ilderton, Ilderton Chrysler, Dodge, Jeep & Ram

Jack Jezorek, Audubon Society

Barry Kitley, High Point University

Paul Lessard, High Point Community Foundation

Mark Lindsay, Lindsay Commercial Properties

Teresa Loflin, The Art Gallery at Congdon Yards

Heidi Majors, YWCA

Willa Mays, Growing High Point

Rebekah McGee, Downtown High Point

Jerry Mingo, Burns Hill Neighborhood Association

Jim Morgan, Morgan Herring Morgan Green & Rosenblutt Attorneys

John Muldoon, Cohab.Space

Tammy Nagem, High Point Market Authority

Megan Oglesby, Congdon Family Foundation

Leah Price, Triad Business Bank

Kevin Smith, Atrium Health Wake Forest Baptist **Mike Slusher,** Davis, Martin, Powell & Associates, Inc.

Tom Van Dessel, Splashworks

Carl Vierling, Greater High Point Food Alliance

Caren York, Vann York Auto Group

City of High Point Staff Team

Greg Ferguson, Deputy City Manager

Stephen Hawryluk, Budget & Performance Director, Budget & Evaluation Dept.

Ryan Ferguson, Marketing Manager, Communications & Public Engagement Dept.

Noelle Miller, Communication Specialist, Communications & Public Engagement Dept.

Nena Wilson, Director, Community Development & Housing Dept.

Michelle McNair, Community Resource Manager, Community Development & Housing Dept.

Montana Brown, Manager, High Point Economic Development Corporation

Tyler Berrier, *Director, Electric Services Dept.*

Trevor Spencer, Director, Engineering Services Dept.

Brian Evans, Deputy Fire Chief, Fire Department

Reggie Hucks, Director, Inspections Services Dept. Mary Sizemore, Director, High

Point Public Library

Tracy Pegram, Assistant Director, Parks & Recreation Dept.

Dick Thomas, Parks Supervisor, Piedmont Environmental Center

Robby Stone, *Director, Public Services Dept.*

Greg Venable, Director, Transportation Dept.

Mark Kirstner, Director of Planning, Piedmont Authority for Regional Transportation

City Managers Office

Tasha Logan Ford, City Manager

Greg Ferguson, Deputy City Manager

Damon Duquenne, Assistant City Manager

Eric Olmedo, Assistant City Manager

Planning & Development Dept. Staff

David Fencl, Senior Planner

Sam Hinnant, Senior Planner

Amy McBride, Senior Planner Herb Shannon, Senior Planner

Kevin Edwards, GIS Analyst

Kaylen Francis, GIS Analyst

Gina Lindsey, Administrative Coordinator

Genine Solis, Administrative Specialist II

Clint Brown, Administrative Specialist I

Guest Speaker

Anita Brown-Graham, Director of ncIMPACT Initiative, UNC School of Government

Project Management Team

Sushil Nepal, Director, Planning & Development Dept.

Heidi Galanti, Project Manager, Planning & Development Dept.

Andy Piper, Planning Administrator, Planning & Development Dept.

Matt Ingalls, czbLLC

Thomas Eddington, czbLLC

Lauren Holm. czbLLC

Larry Weston, czbLLC





7-8

Connections to Planning Efforts

A Community-Driven

9-12

What Do We Know?

13-14

Organizational Framework of the Plan

15-16

Glossary of Key Terms



Market Square in downtown High Point.



Steering Committee members discuss core values.

17-18

Elements of the Vision

19-20

Core Values & Planning Principles

21-26

Our Priorities

What Do We Know? **Desired Outcomes of** the Priorities

27-28

Preferred Growth Scenario

Scenario Planning for the Next 20 Years



A Residents share their feedback at one of the three rounds of community open houses.

Steering Committee members work in small groups discussing the growth framework and place types.



Components of the **Growth Framework**

31-32

29-30

AMEWORK

 \sim

OWTH 0

JR N

How Did We Get Here?

33-44

Component 1: Activity Centers and Key Corridors

45-50

Component 2: Place Types and Map What They Look Like

51-54

Component 3: Open **Space Preservation**

55-56

Component 4: Urban Design and Great Streets

57-58

Our Way Forward Strategic Framework for Implementation

59-60

Implementation Task Force and Strategic **Initiatives**

61-68

Cultivate a Sense of Community and Unity Actions and Strategies

69-74

Strengthen the Sense of Place and Economic Vitality of Downtown Actions and Strategies

75-82

Diversify and **Integrate Housing** with Other Land Uses and Transportation **Options** Actions and Strategies

83-84

Addressing **Consistency for** Rezoning

85-87

Implementation Timeline

88

Immediate Next Steps

89-90

We Hear You!



Mural on the front facade of the Washington Drive Resource and Enrichment Center.



V \geq

Public Review Draft February 2024High Point 2045 Comprehensive Plan

Welcome to High Point 2045, a plan to create a stronger, more sustainable, and vibrant High Point.

High Point is home to approximately 115,000 residents and is growing. By 2045 High Point is projected to grow

is projected to grow by more than 26,000 people and 10,000 new households. There are several major employers from Ralph Lauren to High Point University to Thomas Built Buses the oldest surviving bus manufacturer in North America. By way of the Carolina Core initiative, the world's first Toyota battery manufacturing facility is coming to the High Point area. The battery manufacturing facility in Liberty, NC, is expected to be operational in 2025. This could not only add job opportunities for High residents it could lead to additional demand for housing in High Point. In addition, there are thousands of people that work in High Point every day that do not live in the City. High Point should find ways to entice these commuters to live and/ or open a business in the City. Most residents are within 10-minutes of one of High Point's 42 parks or 15 miles of


greenway. Quality of life is high for many in High Point. However, early in the High Point 2045 process, it became clear that despite all the great things High Point has to offer, residents want more. Rather than business as usual, the High Point community is looking to make a course correction. Like most American cities, it wants to continue to grow but wants to do so in a way that is more dense, more walkable, and more inclusive. In short, more urban. It wants to ensure that there is greenspace for future generations and that downtown is vibrant, and neighborhoods are strong. It aspires to have a city where everyone has the opportunity to share in High Point's success.

The City of High Point is known as the "Furniture Capital of the World." The High Point Market is the largest home furnishings

High Point Market is the largest home furnishings industry trade show in the world, with more than 11 million square feet of showroom space and attracting nearly 100,000 buyers and exhibitors annually from across the world. The home

furnishings industry has been a defining feature for High Point since the late 19th Century and is still the linchpin to the local economy, however there is much more to High Point than furniture.

Since the adoption of the City's first comprehensive plan in 1928 it has continued to produce comprehensive planning documents on a regular basis with plans adopted in 1947, 1958, and every decade after that up to the City's current land use plan, which was adopted in April 2000. A lot has changed in High Point since 2000 and it was time to renew the community's vision and craft a plan to achieve it. High Point 2045 is a comprehensive plan that reflects the community's vision with strategies and actions to move it forward. It provides leaders and organizations throughout the community with the tools for making consistent, well-informed, and strategic decisions to achieve well-defined outcomes. It's an exciting time for High Point!



Public Review Draft February 2024

What is a comprehensive plan?

As the City's long-range plan, the comprehensive plan establishes and sets the general direction for policymaking and investment for the next decade or more. It includes a conceptual roadmap for land use and development and provides the foundation for zoning and other land development regulations. The

community's





vision, which is rooted in the community's values, articulates the City's future but does not determine it.

Comprehensive plans have the potential to provide communities with strategic direction on any number of things that are deemed important. High Point 2045 embraces this strategic approach by identifying the community's priorities and outlining a framework for making decisions and managing growth consistent with the community's vision.

The 2045 planning horizon was selected because it's a duration long enough to change the trajectory of the City's development and redevelopment pattern while avoiding weakening the community's vision with short-term status-quo thinking. It's recommended that the comprehensive plan be reviewed and updated, if needed, in 5 years and completely updated in 10 years.

How does a plan become a reality?

A comprehensive plan's vision becomes a reality only when a community is willing to make the choices that will bring it to fruition. How the community spends money, shapes regulations and policies, and decides "what goes where" will determine if the comprehensive plan is implemented.

When community leaders are committed to making decisions consistent with High Point 2045, it will be reflected in the following:

Capital **Improvement** Plans (CIPs)

CIPs involve the annual allocation of resources to pay for improvements to public facilities, equipment, and infrastructure. The comprehensive plan should provide significant direction for CIPs.

Land Use and Design Regulations

The comprehensive plan provides policy guidance for the zoning code, which determines land use, density, and other characteristics of the built environment. After the plan is adopted, the code should be updated to reflect the plan.

Housing and Neighborhood **Policy**

Goals related to housing can be realized through the zoning code, as well as the allocation of resources to encourage specific types of investments in new or existing housing.

Economic Development **Policy**

Actions to promote economic activity of specific types and in specific places—to create jobs, build the tax base, or provide desired services—can be molded to reflect

Transportation and Infrastructure

The comprehensive plan should influence how federal, state, and local transportation and infrastructure dollars are allocated to improve conditions, boost capacity, or change how infrastructure is used.

Parks, Recreation and **Open Space**

The CIPs, general fund, and zoning code can all be used to support investment in parks and recreational facilities and preserving open space to meet quality of life goals expressed in the plan.

Small Area Plans

The comprehensive plan cannot provide detailed direction for what should happen on every block. However, subsequent plans or updated plans for specific neighborhoods, corridors, and areas can be developed that reflect the spirit and intent of the comprehensive plan at a more granular level.

A community-driven process

The High Point 2045 planning process included three overlapping phases over 15-months between January 2023 and April 2024. It was guided by a **Steering Committee and the general** public to ensure that the plan reflects the community's vision and preferred direction.

The High Point 2045 process was informed and guided by the High Point community through several methods of engagement.





A 23-member steering committee

owners, and civic leaders worked

throughout the process. Their input

of local residents, businesses

closely with the planning team

was supplemented by meetings

with City staff and discussions with

City Council and the Planning and

Steering Committee



Steering committee members hosted Kitchen Table Conversations small, facilitated discussions with groups of neighbors, friends, and colleagues. These discussions helped to identify community values and priorities.

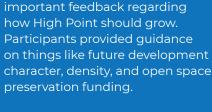


Online Survey

An online survey included **nearly 400 participants** and provided

Open

Houses





Zoning Commission.

Stakeholder Groups

Early in the planning process, meetings were held with local stakeholder groups including Art and Neighborhoods, Banking and Business. Development and Real Estate, Institutional Partners, and Environmental and Civic. These groups provided early insight into key challenges and opportunities to be considered in developing the High Point 2045 plan.



In-person and interactive open houses were held in each of the three phases. Daytime and evening meetings were held each round. An online version was also available for two weeks following each round. The open houses provided the opportunity for residents to learn about the planning process and have in-depth conversations with steering committee members and the planning team about key issues, core values, priorities, as well as the preferred growth framework.



lighPoint2045.org

A project website was developed at the start of the planning process and was **used to keep** the public up-to-date on the planning process and its findings Community members were also able to sign-up for notifications and share information with the planning team 24/7.

INTRODUCTION

Community Voices

High Point 2045 was as much about having a community dialogue as it was about producing the comprehensive plan.

While the primary purpose of High Point 2045 was the production of a comprehensive plan to help manage anticipated growth and development in the City, it provided the opportunity for the High Point community to talk about important community topics. The HighPoint2045 comprehensive plan was developed through broad and robust community engagement and the community's voices were instrumental in crafting all aspects of the HighPoint2045 Comprehensive Plan.

66 I'm concerned about the lack of

reasons to visit downtown High Point in-person."

There needs to be a GREENING of the City. The great destination cities all have green spaces for people to enjoy the outdoors."

66 We need less suburban sprawl."

People are struggling to meet very basic needs related to employment, housing, access to food, health and healthcare, and a sense of stability and belonging in a city that continues to grow."

C Include everyone (lower income, diverse population, north High Point, etc.) in the growth."

66 I worry about not being "one" community. We` are divided in many ways — racially, economically, north from south, etc."

66 Beautification of the 'gateways' into the City (e.g., street trees, sidewalks, overall aesthetics, etc.) is needed." **Lack of housing** and things to attract younger (20s/30s)community members."

Access to things like grocery stores and medical facilities is a real challenge for residents without access to cars."

New residential development opportunities, at higher densities, should be pursued in and around downtown."

OUTREACH BY THE NUMBERS



The High Point 2045 Comprehensive Plan outreach efforts post link clicks

2,531

Facebook /

Engagement HQ —— informed visitors who clicked on a link within the platform

Emails sent to NotifyMe users

Emails sent to

partner organizations **top employers** in the city to help promote open house events/online survey

Approximately 4,000 project business cards/flyers distributed

Utility bill inserts sent out and ads placed in High Point Transit

















INTRODUCTION

Public Review Draft February 2024

Strong connections to planning efforts already in place to ensure implementation

At this moment, in hundreds of cities across America, planners are asking residents to create a twenty-year vision for a better community—perhaps a safer one, with better schools, more parks, less traffic. It

is a seductive vision indeed. In theory, the city planners use the results from this "visioning" exercise to help develop comprehensive land use plans, neighborhood plans, zoning ordinances, watershed plans, transportation improvement plans, and a wide array of other city planning products.

Twenty years later, how do we know if the vision was achieved? Was the plan useful in any way? Was it carried out, or was it simply supplanted by another vision, and yet another one, until the community residents exclaim, as one angry San Diegan did, 'I've been involved in so many visioning processes over the past twenty years I'm starting to hallucinate! Let's get something done!'

> Leora Susan Waldner, Planning to Perform: **Evaluation Models for City Planners**

Planning is challenging work and implementing a plan's strategies is far more challenging. It requires an ongoing funding commitment by the jurisdiction that initiates the planning effort – this may be in the form of a General Fund line item or a General Obligation bond, or both, to ensure the recommended work gets done.

High Point has a long history of high quality planning work that overlaps many City departments from Planning and Development to Parks and Recreation to Community Development and Housing, etc. Simultaneous to the production of this comprehensive plan, an audit of many of these prior planning efforts was conducted to better understand not only the particular components associated with each of those efforts but also to see if implementation followed the planning work. It is noteworthy that 209 plans were part of this policy/plan audit.

The upside is there are recommendations from earlier planning efforts that fit almost seamlessly with those contained within this plan. Unfortunately, far too many of those recommendations have not been implemented. To the extent this plan can both capitalize on those related planning efforts and breathe new life into some of the recommendations. there is a greater chance that follow through and implementation will occur for this comprehensive planning effort.

The following plans are noteworthy for their inclusion of recommendations that fall in line with those contained within this plan. This list includes those plans most relevant to this comprehensive planning effort and may be referenced throughout this document. Other plans, not included here, may also be referenced in this document and some may be still applicable and relevant to the City but do not specifically align with the priority areas for the comprehensive plan.

Neighborhoods and Small Area Planning

Core City Master Plan (2007) Downtown High Point

Washington Drive District Plan (2008)

Blueprints for Southwest High Point (2023)

Northwest Area Plan (2011)

Citywide Planning

Strategic Plan (2023)

Community Inventory and Analysis (2021)

Community Growth Vision Statement (2006)

Housing and Community Development

Community Development and Housing Annual Action Plan (2021)

HOME-ARP Allocation Plan (2022)

Next Steps Report -Place Based Economic Development (2022)

One High Point Commission: Reparations and Reconciliation Report (2023)

Transportation, Complete

PART Regional Travel Demand Model (RTDM) (In Progress)

High Point Pedestrian Plan (2017)

High Point Regional Bike Plan (2019)

High Point Greenway Plan

High Point on the RISE: Reimagining Infrastructure for Sustainability and Equity (2021)

(STIP) State Transportation Improvement Program (2022)

Environmental and Recreation Planning

Parks and Recreation Master Plan (2018)

Integrated Watershed Assessment Framework (IWAF) (In Progress)

Financial and Economic Development

American Rescue Plan Act (ARPA) Funding Plan (2021)

Zoning and Land Use

Downtown Mixed-Use Area Plan (2017)

Airport Overlay Policy Evaluation (2021)

Eastchester Drive & I-74 Land Use Assessment (2022)

Guilford College/Wendover Land Use Evaluation (2022)

Jamestown Bypass Assessment (2022)



Core City Master Plan (2007)



Blueprints for

Southwest High Point (2023)

High Point Greenway Plan (2021)





Complete Streets Manual (2019)

▲ One High Point Commission: Reparations and Reconciliation Report (2023)

▼ Parks and Recreation Master Plan (2018)







Complete Streets Policy (2019)

We've noted throughout this plan how previous plans and studies are supported and aligned with elements of the High Point 2045 Comprehensive Plan.

Public Review Draft February 2024

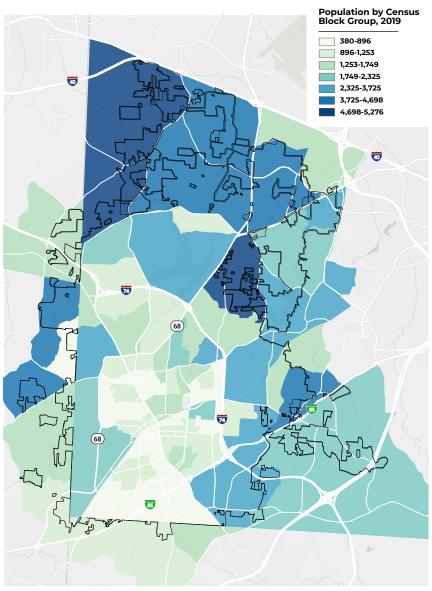
WHAT DO WE KIND 12 POINT WHAT DO WE FAST FACTS ABOUT HIGH POINT

High Point is one of three primary cities in the Piedmont Triad region. Although High Point, Greensboro, and Winston-Salem have their own character and make unique contributions to the Triad, people are often served by all three. Due to proximity, it's not unusual for someone to live in one city and work, shop or seek entertainment or recreation in another. To better understand how High Point is or is not changing on key metrics, it sometimes helps to consider or make a comparison to Greensboro and Winston-Salem or the Triad as a whole.

High Point's population is growing and much of the growth is taking place in the northern portion of the City.

High Point's population grew by just under 10% between 2010 and 2020, which is similar growth experienced by the other two Piedmont cities -Greensboro and Winston-Salem.

The City of High Point has a noticeable divide from the north to the south and most significant is the concentration of population. More than 75% of the population lives north of downtown and much of their economic and social energy is directed to the north to Greensboro and Winston-Salem. Based on the public engagement, a noticeable disconnect exists between residents of High Point that live north of the downtown area and those that live south of this area.



Source: US Census, 2019





High Point is growing more culturally and

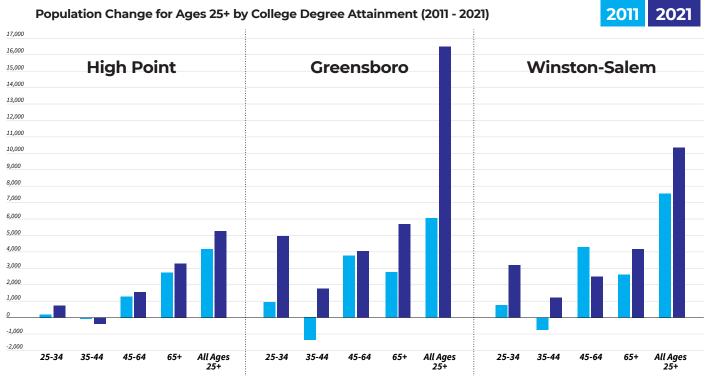
ethnically diverse.

High Point became more diverse between 2010 and 2020. All races reported by the U.S. Census Bureau except for White experienced significant growth in the ten-year period. The White population decreased by 7.3%, the African American population increased by **6.4%**, the Asian population increased by 58.4% and the number of Hispanics was up by 44.5%.

Population change for the 35 - 44 age cohort, with a college degree, has declined.

The Piedmont Triad remains a desirable region and has realized about a 10% increase in population over the past decade – about the same as the state of North Carolina. Alongside this growth, the region has continued to retain many of the key workforce cohorts, specifically those with a college degree.

The population change for the 35 – 44 age cohort, with a college degree, has declined in both 2011 and 2021 for the City of High Point. Both Greensboro and Winston-Salem have seen a reversal of this trend from 2011 to 2021 and now show an increase.



Source: US Census 2021 5-yr ACS

INTRODUCTION

Public Review Draft February 2024High Point 2045 Comprehensive Plan

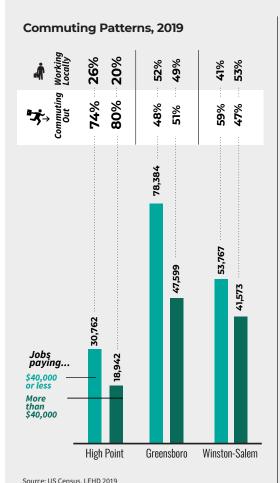
Nearly 75% of High Point's workforce commutes to work outside of the City.

Workers in High Point are much more likely to commute to their jobs outside of the City compared to their counterparts in the Piedmont Triad. While approximately 50% of the total workforce in both Greensboro and Winston-Salem commute outside of city limits for work, nearly 75% of the workforce in High Point commutes to work outside of High Point. Regardless of income, there are fewer job opportunities in High Point compared to its peers in the Piedmont Triad. In addition, there were more than 43,000 people commuting into High Point, as opposed to approximately 36,000 High Point residents commuting out to other cities.

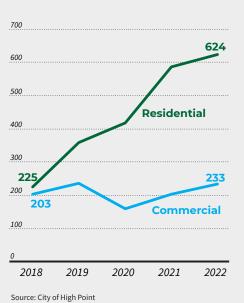
Building permits issued in High Point indicate a robust housing market but commercial construction appears to be flat.

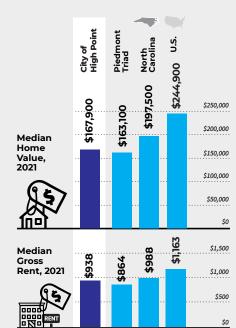
The number of building permits issued can be indicators of growth or stagnation in particular segments of the economy. For example, residential permits are a key indicator of demand in the housing market and an upsurge of commercial building permits often indicates businesses are expanding, or new companies are being established.

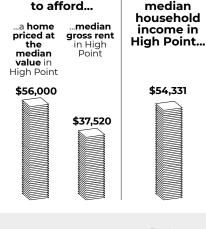
Residential permits have been trending upward since 2018 whereas commercial permits have been relatively flat with a dip in 2020, likely due to COVID. Between 2018 and 2022, 18% of commercial building permits and 89% of residential permits were for new construction.



Building Permits for Jobs Valued at \$50,000+, 2018-2022








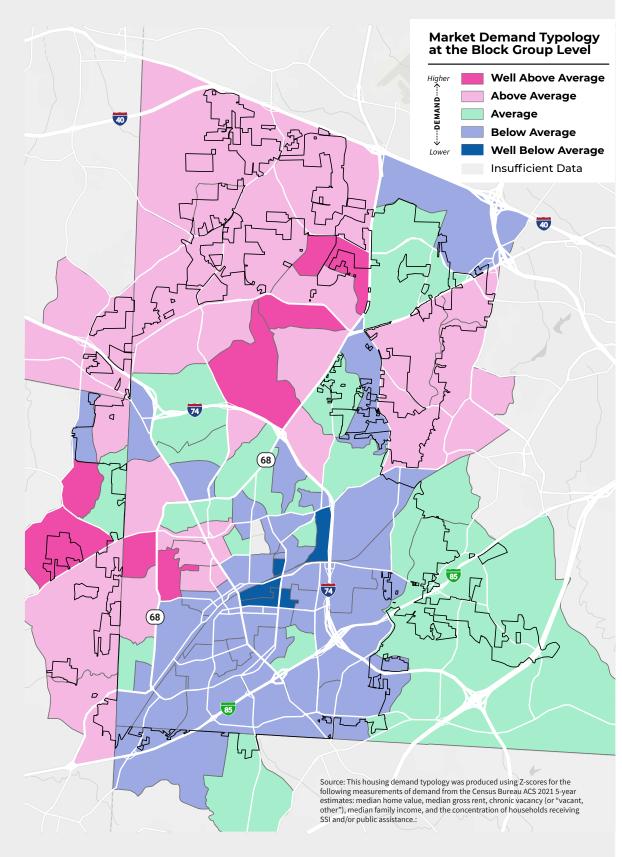
Actual

Income needed



A ratio between 3.0 and 3.5 indicates a market where supply and demand are generally in balance, and where the median ousehold can afford the median house.

Source: Census Bureau 2021 5-year estimates; incomes needed to afford housing costs in High Point were determined by using the 30% of income affordability threshold for renting and the rule of imb that a household can afford to pay 3x its income on a tradi tionally financed home purchas



Housing indicators for the City as a whole suggest a very stable market that mirrors the region.

The City of High Point is, in many respects, an average housing market within the Piedmont Triad. Like the overall region, the value of a typical house in High Point is about 15% less than the typical home in North Carolina and 30% less than the typical home nationwide. Rents are also lower in High Point than they are statewide or nationwide.

Within the City, housing market conditions are sharply divided.

Housing indicators for High Point as a whole look very different when applied at the census block group level. When a combination of housing demand measurements are used to identify distinct market types within the City, two areas within the City come into focus.

The southern portion of the City is mostly comprised of housing markets with levels of demand that are below the citywide average. In these markets, properties tend to be older and smaller, property values tend to be lower, vacancies tend to be higher, and incomes tend to be lower. Disinvestment in housing by the private market is prevalent.

The northern portion of the City includes housing submarkets with newer, larger properties, higher values and rents, and an economic orientation that tends to look towards the northwest (and Winston-Salem) rather than the historic core of High Point.

DRAFT

Organizational Framework of the Plan

This comprehensive plan is the City of High Point's official policy for the future growth and development of the City. It was created through an extensive public process that brought together residents, business owners, and policy makers to reach consensus on a vision for the future of High Point.

This plan is a decision-making guide for City staff, the Planning and Zoning Commission, and the City Council on a day-to-day basis and shall direct High Point's long-term policies. It is also a guide for the entire community, including individuals, families, businesses, and non-profit organizations and each person or group should consider playing an active role to ensure accountability to this plan.

Commitment Statement by City Council

A comprehensive plan is a long-range and non-binding document. The City can choose to follow it or not, regardless of whether it's adopted. Overtime, public officials and staff are likely to change and unless the comprehensive plan is amended, it remains official policy. That's how long-term visions are implemented. To help ensure the City is committed to following and implementing the comprehensive plan, City Council should adopt a commitment statement. A commitment statement is a formal commitment made by City Council to evaluate the degree to which decisions are in accord with the comprehensive plan - this goes beyond rezoning decisions. Adopting such a statement keeps the plan front-and-center in the minds of City and community leaders.

OUR VISION

There is not a single vision statement per se, but rather a set of **core values** and planning principles that were informed by the community to serve as the underpinning for all future City decisions and actions - consistency with these values and principles is essential to ensuring this plan is successfully implemented.

Core Values & Planning **Principles**







Three priorities, or Big Things, shall be the focus of the City moving forward. It is important that these identified community issues are prioritized by the City's decision-makers.



Cultivate a Sense

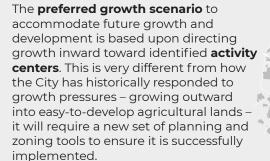
of Community

and Unity





Diversify and Sense of Place **Integrate Housing** and Economic with Other Vitality of Land Uses and Downtown **Transportation** Options







place type, eleven ancillary place types are outlined to clearly identify the recommended development pattern for the City moving forward. Supplementing this newly recommended growth framework, open **space preservation** tools and **urban design** standards are included to ensure the agricultural heritage that exists outside of the City is protected and that new development adheres to a more urban form.

OUR GROWTH FRAMEWORK

Using the activity center concept as a foundational



The final section of the plan incorporates the strategic initiatives that are the carefully planned actions or projects that the City will need to undertake to achieve the desired outcomes for each of the Big Things. There are fifteen strategic initiatives that City staff, the Planning Commission, and the City Council must focus on to ensure this plan is fully implemented:

Cultivate a Sense of **Community and Unity**

Recognize and develop strategies to overcome the disparities that divide our City.

Strengthen the Sense of Place and Economic Vitality of Downtown

Do what is necessary to create a vibrant downtown that coexists with the Market.

Diversify and Integrate Housing with Other Land Uses and Transportation **Options**

Look for opportunities to diversify housing options and create mixed-use activity centers while developing transportation networks for all users.

- **Focused Investment in** the Activity Centers
- **Fund Community Development and** Housing
- **Create a Community Reinvestment Fund**
- **Revitalize Washington Street as a Catalyst Neighborhood Center**
- Collaborate with **Partners to Revitalize** the Southwest Area

- Geographically Focused Investment
- Economic Development Incentives for **Downtown Housing**
- Connect to Core Neighborhoods with Streetscape **Improvements**
- Collaboration with **Local and Regional Partners**
- **Downtown Branding**

Update the Development Ordinance

Initiate a Multifaceted Approach to **Diversifying Housing**

Complete Streets and Transit Options

Connect the City by Completing Sidewalks

Develop a Greenbelt Program

Glossary of Terms

This Glossary of Terms is primarily intended to help local officials and the public understand the terms that are commonly used in the process of making local land use and planning decisions. As in other professional disciplines, many of the terms used in planning and land use are technical. It is our hope that the glossary will be a handy reference that will make the topic of land use and planning less mysterious and more accessible to local officials and community residents alike.

Activity Center

An activity center is a walkable area that often includes a mix of land uses that attract people for shopping, work,

Alternative Modes

Alternative methods of travel other than the automobile, including public transportation (bus and other forms of public transportation), bicycles and walking.

Bike Lane

separately striped and signed lane for the movement of bicycles.

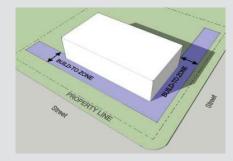


Boulevard

A multi-lane street of high visual quality, usually with a planted center median strip and street trees.

Build-to-Zone

An area of a lot designated for placement of a building facade along a street frontage, usually designated by a minimum and maximum setback.



school, recreation and/or socializing.

An on-street



A voluntary legal

agreement entered between a landowner and a qualified conservation organization or a government entity. The easement permanently limits a property's land uses to protect the land as a natural resource.

Cluster Development

Refers to a residential

portion of

a property

as usable

open space..

Connectivity

interconnected.

leaving the

remainder

The degree to which

the street, sidewalks,

trails, and/or greenways

systems in each area are

Conservation Easement

only,

development designed to

grouping the homes on a

preserve open space by

Core Value

The root belief that quides behaviors, decisions, and actions.



Corridor

Any major transportation route: may also be used to describe land uses along these routes.

Density

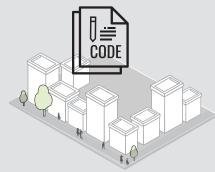
The number of residential dwelling units per acre of land. Densities specified in the comprehensive plan may be expressed in units per gross acre.

Development Pattern

The configuration or organization of the built environment.

Form-Based Code

A method of regulating development to achieve a specific urban form by controlling physical form primarily, with a lesser focus on land use. Formbased codes address the relationship between building facades and the public realm, the form and mass of buildings in relation to one another, and the scale and types of streets and blocks.



Growth Management

A method to guide development to minimize the adverse impacts and maximize the health, safety and welfare of the community.

Land Use

A description and classification of how land is occupied or utilized, e.g., residential, office, parks, industrial, commercial, etc. may include vehicular

Market Geography


The general geographic area from which local businesses typically draw customers.

Mixed-use

Properties on which various uses like office, commercial, institutional, and residential are combined in a single building or on a single site in an integrated development project with significant functional interrelationships and a coherent physical design.

Mixed Housing

Mixed Housing is a range of multi-unit or clustered housing types compatible in scale with single-family homes.



Multi-modal

A transportation system that uses a variety of modes to transport people and goods. Components roadways, transit (bus, rail), bikeways, pedestrian paths (sidewalks, trails), freight railways, and airplanes.

Open Space

Publicly or privately owned land that is devoted to uses characterized by vegetative cover or water bodies, such as agricultural uses, pastures, meadows, parks, recreational areas, gardens, cemeteries, ponds, streams, etc.

Pedestrian Scale

Site and building design elements that are dimensionally smaller than those intended to accommodate U automobile traffic. Examples include ornamental lighting no higher than twelve feet; bricks, pavers or other paving with small dimensions; a variety of planting and landscaping materials; arcades or awnings that reduce the perception of the height of walls; and signage and signpost details designed for viewing from a short distance.

Place Type

Short description of the general development pattern of an area based on the layout, design and intensity of land uses and other physical elements.

Planning Area

The geographic area for the City's long-range planning guidance. The planning area is generally defined by annexation agreements with neighboring jurisdictions. Those portions not within the city limits remain under county jurisdiction until annexed into the City.

Planning Principle


Statement of a desirable outcome that guide decisions and help to translate values into actions.

Quality of Life

The total experience of community life consisting of a series of factors, both tangible and intangible, such as: economic vitality, public safety, education, housing, environment, recreation, arts and culture, and community character.

Urban Street

A street abutted by a mix of higher intensity uses and generally characterized by active ground floor uses (retail, cafes, etc.), interesting and diverse architecture, and a high level of pedestrian activity. Parking is typically located to the rear or side of buildings.



Walkshed

The land area within a defined walking range of a specified location.

Public Review Draft February 2024

Core Values & Planning Principles





Our decisions and actions will be guided by our values and principles.

Priorities Our focus will be to make progress on three key issues.



Strengthen the Sense of Place and Economic Vitality of Downtown a Sense of Community and Unity Diversify and Integrate Housing with Other Land Uses and Transportation Options

Preferred Growth Scenario

Our future growth and development will be framed by mixed-use activity centers and key corridors.





This section discusses each of the three components in more detail. Together they not only form the community's vision but also provide the foundation for Our Growth Framework and Our Way Forward - the final two sections of the High Point 2045 Comprehensive Plan.

Our Plan to Guide High Point for the Next 20 Years

A community's vision should be far reaching yet realistic. It should reflect community voices and highlight the things that matter most. It should be intentional but flexible. The High Point 2045 planning process was designed to reveal these characteristics and incrementally build the community's vision.

Where do we want to go?

There are three components that collectively make up the High Point 2045 vision. Core values and associated planning principles form the decision-making framework and priorities framed by three key issues, known as 'Big Things,' will be a focus of the plan. The preferred growth scenario will help define a new urban development pattern comprised of mixed-use activity centers and key corridors.



OUR VISION

Public Review Draft February 2024



It is often difficult to predict our future. If we only had a crystal ball, we would know exactly what our future will bring. We could proactively plan and make every decision ahead of time. We don't have that luxury. City staff, elected officials, appointed boards, and other community leaders and organizations will need to make decisions in the future about things they have no way of knowing or even anticipating today. Things like repaving a street or upgrading a playground in a park might seem straightforward. However, what if more than one park needs to be

upgraded at the same time and each is in a different part of the city? On what basis will those types of decisions be made? What about a proposal for rezoning or the location of a proposed controversial project?

High Point will likely make hundreds if not thousands of unanticipated decisions in the future. To achieve consistency with the policies in the comprehensive plan and ensure everyone is moving in the same direction is to have an agreed-upon set of core values and planning principles at the foundation of the

community's vision. The core values and associated planning principles below were developed by the High Point community early in the comprehensive planning process. Interpreting these values and principles as a community, and applying them to a broad range of short-term and long-term decisions, will be an ongoing task and a key part of the implementation process. Together these form a decision-making framework that is meaningful and durable.



Core Values

We are committed to being...



an inclusive community

We will consider voices and perspectives from as many people as possible to ensure that ownership of what we achieve is shared.

Our actions will reflect a commitment that progress is evident throughout our city.



an **entrepreneurial** community

We will be innovative, flexible, and adaptable to **become a resilient and** future-driven city.

Our decisions should continue to reflect our enterprising spirit and that we are willing to seize opportunities.



a **creative** community

We might look to other communities to learn what worked for them and what may be helpful to us, but we will not shy away from viewing things from a new perspective and being innovative in our

Our decisions will reflect our commitment to explore and try new approaches and solutions to familiar issues.



Planning Principles

Work together and include all voices

Include more voices and look to distribute opportunities equitably.

Decisions should reflect a commitment to including voices from throughout the city before final decisions are made. This will help build connections and trust within the community.

thinking and strategic risktaking

Support critical Being an entrepreneurial community requires a willingness to take calculated risks. There is not reward without some risk.



Decisions we make should acknowledge the realities of risk, include necessary mitigation measures to manage risks, and reflect a commitment to learning from our

Strategic risk is knowingly assuming a risk because it is believed that the potential reward outweighs the potential downside.

Set standards that will move make us proud decades from now

Quality of place is an important factor in people choosing where to live or spend time. We must establish standards us forward and that improve quality of place to ensure that we build a city that attracts the next generation of residents and businesses.



Holding ourselves to high standards builds pride within **the community**, expresses pride to visitors, and ensures the durability of the investments we make.

Build and celebrate our own identity

The home furnishings industry has a long tradition of being a significant contributor to our economy and our identity. We must nurture it while diversifying beyond it.

Leverage our assets and build unique characteristics that celebrates our identity within the Piedmont Triad.





principles guide our decisions and help us translate our values into actions. HighPoint2045 includes four basic principles to consider as decisions are made to ensure adherence to the community's core values.



OUR VISION



BIG THING

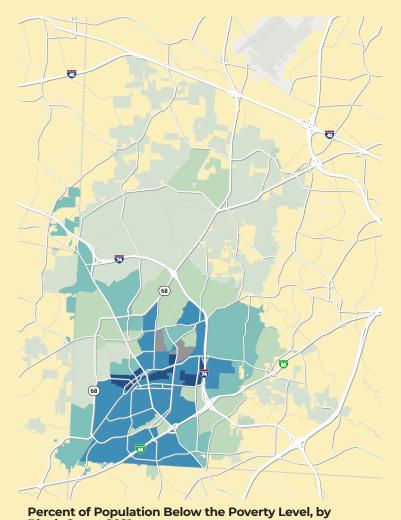
Cultivate a Sense of Community and Unity

Recognize and develop strategies to overcome the disparities that divide our city.

Why is this a priority?

There is a widespread sense that the city is disconnected and there is a north/south divide that creates what feels like two different cities economically, racially, quality of infrastructure, provision of amenities, and other physical and social characteristics. Some people believe that the city is not just divided between the north and south but is compartmentalized to the point where it feels like three or even four small cities.

These disparities in High Point, and the corrosive impact they have on a shared sense of community in the city, did not take shape overnight and will not dissipate overnight. Recognizing these disparities is the first step in the right direction.



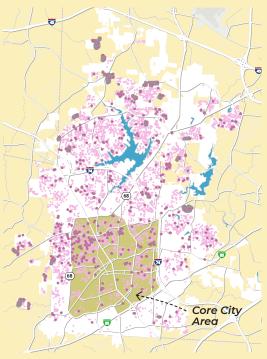
Block Group 2021 0% 9% 20% 32% 52% 100%

Source: 2021 American Community Survey 5-year estimates. No Data

What do we know?

At least in part, the sense of a north / south divide is exemplified by several demographic characteristics.

While neighborhoods in the northern half of High Point are prospering, many in the southern half are struggling. Several neighborhoods in south High Point have individual and family poverty rates that are more than double the national and state average. In addition, median household income and homeownership rates are significantly lower than north High Point. For decades, these neighborhoods have been home to a large share of the City's African American population and other marginalized populations. For households living in these neighborhoods, incomes are often too low to afford the housing available. That means that moving elsewhere in the city, especially to north High Point, is rarely an option.



2018-2022 Residential Construction Permits (\$5,000+ in Project Value)

\$5,000 to \$49,999 • \$50,000 or more

Median Family Income,

\$22,422 \$40,000 \$50,000 \$80,000 \$100,000 \$154,474

Source: 2021 American Community Survey 5-year estimates.

by Block Groups, 2021

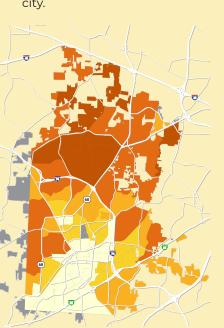
No Data

Source: City of High Point permit data.

Investment in residential development has been taking place throughout much of High Point but major investments are concentrated in a few key areas. Since 2018, most residential

construction including new builds and remodels have and major remodels or upgrades valued at greater than \$50,000 (purple dots) are concentrated northwest of downtown and in a few the northern portion of the city. These clusters correlate with assessed value which contributes to wealth building for many owners in these neighborhoods. Investments less than \$50,000 (light pink dots) are in existing homes and more distributed throughout the city.

occurred north of downtown. New residential development other key pockets throughout



29% 45% 60% 75% 85% 98%

No Data

Source: 2021 American Community Survey 5-year estimates.

Homeownership

Family Homes), by

Block Group, 2021

Rate (Single-

What outcomes do we want to achieve?

It is often difficult to know whether a community is making progress on its goals and priorities, especially when involving things that can't be directly measured. With sense of community and unity there are a number of demographic and socioeconomic characteristics that can be good indicators of progress. The general sentiment of the community can also help to measure success.

We will know we are making progress when:

High Point's status as an economic and cultural hub of the Piedmont Triad has strengthened, with businesses and households routinely choosing High Point over Greensboro and Winston-Salem.

> New housing and businesses are springing up on previously vacant lots in neighborhoods that haven't experienced development in a long time.

The sense of a north/ south divide in the city has diminished and socioeconomic gaps have narrowed.

OUR VISION

PRIORITIE

Review Draft February 2024

DRAFT

BIG THING

Strengthen the Sense of Place and Economic Vitality of Downtown

Do what is necessary to create a vibrant downtown that coexists with the Market.

Why is this a priority?

A large portion of downtown High Point feels inactive. The Market contributes to this inactivity because the event takes place a few weeks each year. Many people do not understand why these buildings, at least the first floor, can't be activated during the time the Market is not taking place. The reality is there is much going on in those buildings throughout the year, but it is not generally visible to the public. The Market is complex and critical to the local economy. Although it contributes to the feeling that downtown is underutilized most of the year, it is not the only cause or solution.

Downtown is in the process of being re-envisioned and rebranded. These things are a step in the right direction, but more must be done to improve the look and feel of the streets and build the critical mass necessary to create a vibrant downtown that coexists with the Market.

What do we **know**?

The High Point Market makes the largest economic impact of any event in North Carolina.

The High Point Market occupies a large portion of High Point's downtown - more than 11.5 million square feet in 180 buildings. It is recognized that many of the buildings, especially the ground floor, contribute little to the day-to-day vibrancy of downtown streets. However, the event is critical to the short-term and long-term success of downtown. It creates thousands of local jobs, generates hundreds of millions in tax revenue, and attracts worldwide attention.

The Market is important to High Point and downtown. Finding opportunities to enhance the experience along streets in the Market district will be important as well as improving the sense of place and vitality of other parts of downtown.

ECONOMIC IMPACT



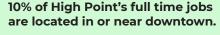
More than **\$6 BILLION ANNUALLY** generates more than



\$200 MILLION in state and local tax revenue

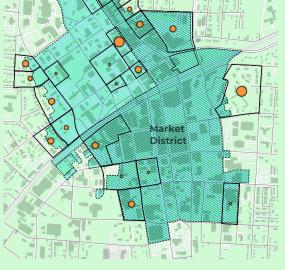
Source: High Point Market Authority





There are more than 63,000 jobs in High Point. Approximately 6,475 jobs are located downtown. 1,400 of those are in the public sector such as city or state jobs and another 2,725 are associated with the hospital (located in the northwest corner of the downtown). It's worth noting that more than a 1,000 new jobs have been created in the downtown between 2019 and 2023. A greater number of downtown businesses and workers could help to grow demand for downtown housing and retail, such as restaurants and shopping.





Downtown Blocks with Housing Units,

base. Expanding housing opportunities and getting more people living

restaurants, shopping, and recreation is an important attribute to urban

living and as the number of housing units grow so will the demand for

in the downtown area will add viability. The ability to walk and bike to

We will know we are making progress when:

be tracked and measured.

What outcomes do we

For downtown to have the

vibrancy people want and expect,

characteristics are working together

from buildings that engage the

streetscapes to a mix of land uses.

ingredients for success and they can

All of these things are important

street to attractive and inviting

more people need to be living

and working there. Sense of

place develops when several

want to achieve?

eview Draft February 2024High Point 2045 Comprehensive Plan

Downtown streets feel walkable because they not only have sidewalks but street trees, pedestrian level lighting, crosswalks, benches, trash receptacles, and other pedestrian amenities.

> People can be seen walking around downtown because it's a cool place to be. There are things to do and see, and people like to hang out there.

Storefronts outside of the Market district are active and feel alive with a mix of retail and commercial businesses.



Currently, opportunities

to live in downtown are

A large portion of what

downtown High Point

High Point Market. The

required footprint for

the Market leaves few

opportunities to build

necessary to support

people living downtown

restaurants, offices, and

retail. According to the

the critical mass of

typical downtown

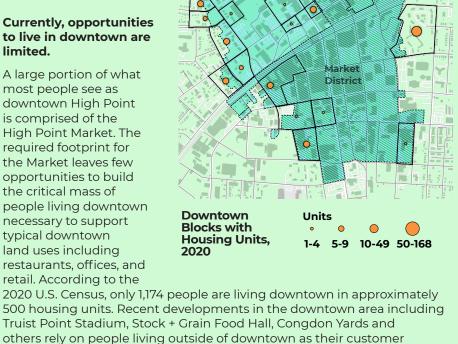
local businesses.

land uses including

most people see as

is comprised of the

limited.



Draft February 2024

BIG THING

Diversify and Integrate Housing with Other Land Uses and Transportation **Options**

Look for opportunities to diversify housing options and create mixeduse activity centers while developing transportation networks for all users.

Why is this a priority?

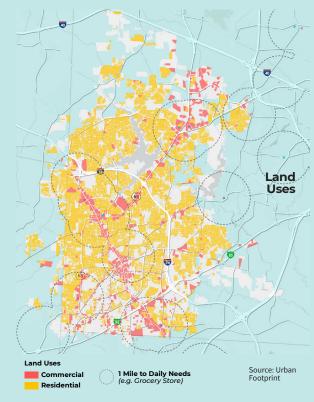
Throughout the planning process participants made it clear that they want a more connected city. There is a widespread sense that infrastructure for walking and biking is insufficient in many parts of the city and that the connections between transportation and land use is falling short for many people especially for those who cannot or choose not to drive or own a

Cities are comprised of all types of people with different preferences and needs and city transportation and land use policies should reflect that. Transportation and land use are inextricably linked. When homes and workplaces are near stores and parks, walking, biking, and transit are made possible and convenient. This integrated approach can help to not only expand mobility options but can also work to reduce longterm infrastructure costs, lower greenhouse gas emissions, and preserve open space.

What do we **know**?

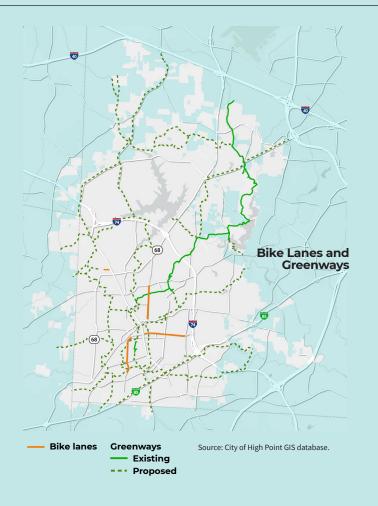
Highly separated land uses often require people to drive to multiple locations to meet their daily

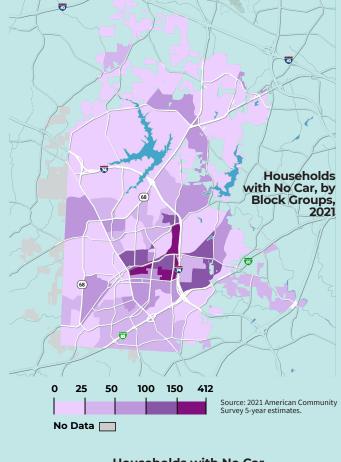
Much of the development fabric outside of downtown and the core neighborhoods is suburban in design with separated land uses. This is a result of typical pattern of zoning in America characterized by the segregation of land uses into specified geographic districts. This has been the predominant approach to development in High Point over the last several decades. As an alternative, mixed-use activity centers and corridors would provide opportunities for people to live and work in closer proximity to a wider variety of land uses.



An assessment of High Point's transportation infrastructure shows significant gaps or deficiencies in the overall multimodal transportation network.

Based on meetings with local stakeholders and members of the public that participated in Open House Roadshows, there is a widespread sense that High Point has a high dependency on the car and getting around by other forms of transportation, such as bicycles, public transit, and walking is difficult if not impossible in many areas. Although High Point has a complete streets policy that aims to create streets that accommodate driving, walking, biking and transit use, facilities for modes other than driving are typically the first to be cut when budgets get tight.





26

Bike Lanes

High Point has approximately seven miles of bike lanes which are limited to a few streets near downtown. In comparison, the City of Greensboro has 62 miles of bike lanes with the goal of 77 miles by 2025.

Greenways

High Point has recently received grant money to expand the greenway system. Greenways and trails are often important components in the recreation system, but typically do not provide the same transportation benefits that multi-modal streets do.

Households with No Car

Although car dependency inconveniences the people who might not want to drive, it severely limits the people who cannot drive or those that do not have access to a car from adequately getting to work or meeting daily needs, such as getting groceries, accessing medical services, etc.

What outcomes do we want to achieve?

Successful progress on diversifying land uses and transportation modes has the potential of impacting everyone that lives or works in High Point. High standards for multimodal streets will improve the mobility for all people, and mixed-use activity centers throughout the city will bring daily needs closer to all.

We will know we are making progress when:

A variety of housing options are available for people in all life stages and incomes.

Parks, trails, and other recreational opportunities are accessible from home and work. Walking, biking and driving are all viable options.

There are areas outside of downtown where you can live, work, and shop all in a compact walkable area.

3

OUR VISION

PREFERRED GROWTH SCENARIO

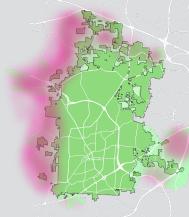
Public Review Draft February 2024

How will we grow?

High Point is likely to see 26,000 new residents, which could equate to more than 10,000 new households by 2045.. Based on these projections along with High Point's core values, planning principles, priorities and existing trends, four scenarios were developed to help the High Point community evaluate and choose between alternative growth paths. All four scenarios assumed the same amount of growth. The differences lay in how High Point chooses to grow.

The framework for High Point's growth moving forward will require a different way of doing things when it comes to development. Rather than greenfield development at the City's edge, most new development will be directed to mixed-use centers. These centers will include a variety of housing types with other uses within walking distances, such as commercial and office uses. For mixed-use to be successful, it requires an urban form where the public and private realms are better integrated with higher densities and more walkable and bikeable streets. Transit becomes more viable as these centers become denser. At the same time, the greenfields at the City's edge will be preserved or developed at very low densities. This new growth framework is outlined in the next section of High Point 2045. What goes where and what it looks like are determined by the regulations the community opts to put in place.





Scenario #1 will see the City continue its march to the north where it will merge with Kernersville and Greensboro and, subsequently, to the west into Davidson County until the Planning Area is filled in.

SCENARIO

Pivot slightly



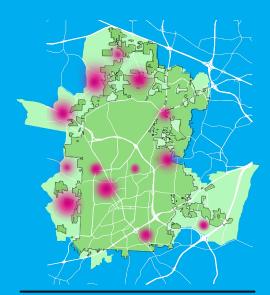
Scenario #2 represents the same growth pattern as Scenario #1 – growth to the north toward Kernersville and Greensboro and growth to the west into Davidson County – but with additional residential densities allowed, the time it takes to reach these boundaries will be extended.

80% Supported

59% Supported

SCENARIO

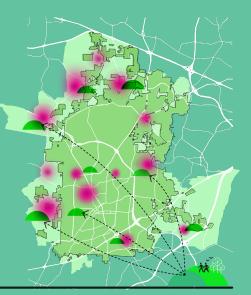
Course correction



Scenario #3 changes the existing growth pattern from low density suburban development by creating new activity centers or mixed-use districts that will concentrate **new development** into a much smaller geographic footprint pockets of development – in the areas to the north and west of the City. Activity centers within the existing City boundary, areas designated for revitalization, will have greater density allowances to absorb much of the development pressure internally and slow the growth outward.

SCENARIO

4 Major course correction



Scenario #4 follows the same growth pattern as Scenario #3 but also requires a financial commitment from City Hall to fund open space preservation and/or acquisition as growth continues. These funds could be used to purchase open space in the areas between designated activity centers in the outlying areas to the north and west of the city as well as strategically target the acquisition of vacant land within the city for new parks.

When four possible growth scenarios were presented at public open houses and discussed with the HP2045 steering committee, there was a general preference for Scenario 4, and overwhelming support for Scenarios 3 and 4.

30

THE CONTROLL OF THE STREET OF

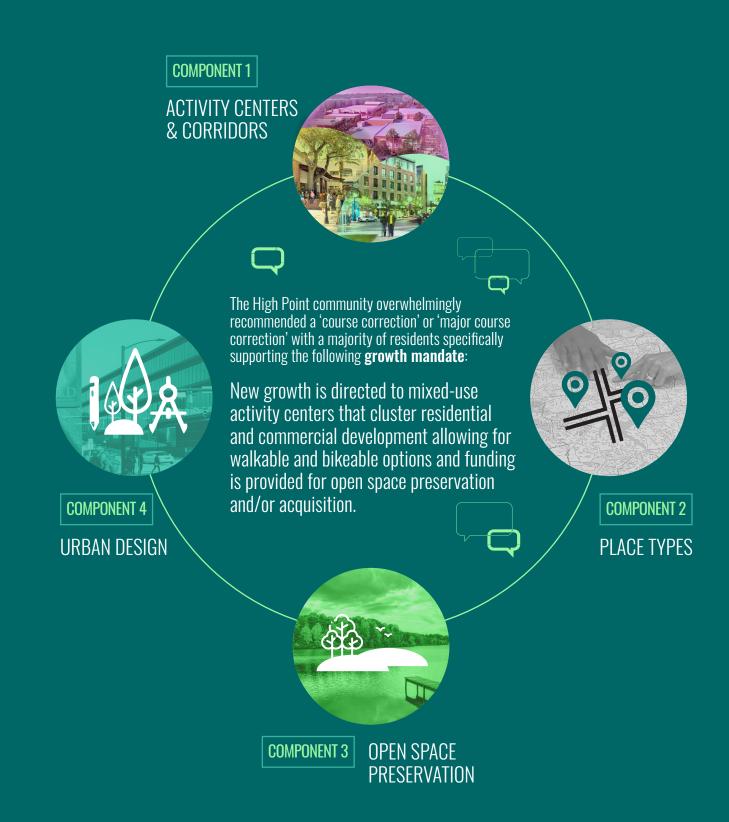
140,000

Additional 26,000 people

Additional 10,000 households

As we continue to grow over the next 20 years, how we develop as a city will influence the kind of quality of life we will enjoy into the future.

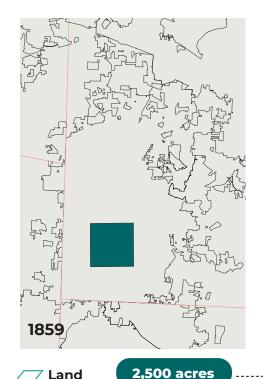
Throughout the High Point 2045 planning process people acknowledged that High Point will continue to grow. However, the community made it clear during scenario planning that it wants to grow differently - with a focus on growing inward. This new growth framework requires several key components working together. Higher density mixed-use **Activity Centers** will concentrate new development into a much smaller geographic footprint. The areas outside of activity centers will be guided by **Place Types** that convey both land use and character. **Open Space Preservation** will ensure that land will be there for future generations to enjoy, and high-quality **Urban Design** will help to create an urban form that all people can be proud of.

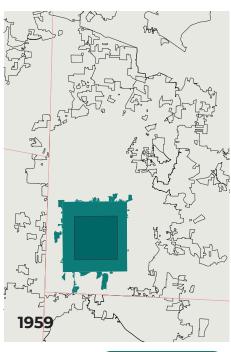


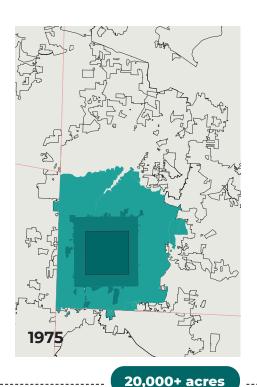
Public Review Draft February 2024High Point 2045 Comprehensive Plan

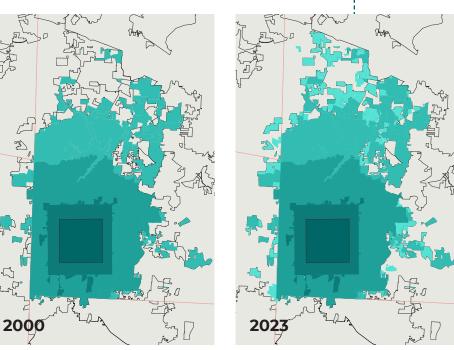
OUR GROWTH FRAMEWORK

HOW DID WE GET HERE?









32,000+ acres 37,000+ acres

114,000

Population

525

62,000

7,000 acres

63,000

Source: Urban Footprint and the Point GIS

The City of High Point was chartered in 1859 and the total area of the City's boundary was two miles by two miles – a box containing approximately 2,500 acres. The development pattern that emerged as the City grew was largely dictated by transportation which was horse and buggy for some and walking for others. Orderly growth centered around the commercial core, early main street or downtown, and radiated outward in a grid pattern.

In 1959, a century later, the City's population was 62,000 and the area of the City had more than doubled to almost 7,000 acres. The growth framework remained consistent - roughly equidistant growth outward in all directions and effectively safeguarded the downtown core as the geographic center of the community, equally accessible to all.

The City's population density at this time was almost nine persons per acre.

By 1975, the City's population had only grown by 1,000 people (1.5%) to 63,000, yet the land area of the City had increased by almost 300% to more than 20,000 acres. Despite the rapid expansion of the City's land area, the pattern of growth remained relatively consistent in terms of distance from the Cty's downtown core - the City grew proportionally outward in all directions.

As a result of this new development pattern, the population density fell from almost nine persons per acre to just over three persons per acre.

After 1975, the pattern of growth via annexations was indiscriminate and, from this point forward, more than 90% of all outward expansion was directed to the north.

86,000

As a result of this development pattern, the city boundary for High Point is very ill-defined in the northern section of the City - to the extent that islands of city and/or county are intermingled.

The 2011 reform legislation made annexations subject to a referendum making voluntary annexations difficult. Although the City has shied away from involuntary annexations in recent decades, the expansion of the City's boundary is now even more challenging.

Today, the City incorporates more than 37,000 acres and, with 114,000 residents, the population density is right at three persons per acre.

What it means for the City?

After a half century of this pattern of growth, the negative impacts on quality of life are undeniable.

This pattern of growth has, over the past 50 years, slowly created an auto-dependent community that now feels very disconnected from the north to the south and from the east to the west. Residents who live north of Oak Hollow Lake are more likely to visit downtown Greensboro than downtown High Point, it's an easy trip via Wendover Avenue. Suburban corridors with big box or chain commercial development have become the new normal. Outside of the downtown, there is a lack of walkable commercial or mixed-use district. With new development. and economic energy, disproportionately located in the northern areas of the City, block after block in the City's southern areas have slowly waned as demand and supply have followed easy greenfield development to the north.

ACTIVITY CENTERS

COMPONENT 1 OF THE GROWTH FRAMEWORK

The community voiced support for a return to the basics of planning and development – districts that include cafes and restaurants, public gathering spaces, a neighborhood grocery store, safe sidewalks, parks and trails, arts and cultural institutions, mixed-income housing options, etc. Based on this community input, these districts are designated as activity centers, the primary element of the growth framework for High Point.

Town Centers

Regional Centers

What is an activity center?

In simple terms, activity centers are mixed-use districts where there is a concentration of commercial and other land uses that attract people for socializing, shopping, entertainment, and work. By directing the majority of the future growth inward into activity centers, pressure to develop in greenfield areas will be reduced.

Three types of centers are represented - regional, town, and neighborhood centers. These activity centers were identified by the planning team based on a combination of factors including, but not limited to: the availability of vacant and /or underutilized land, the likely continuation of recent development trends, notable market strength or weakness, proximity to corridors and expressways, and general distribution throughout the City.

The identified activity centers can be individualized by incorporating the arts to create a unique brand for each. Local art can and should play a significant role in the City's future economic development endeavors.

> In addition to the activity centers, key corridors recommended for streetscape improvements and mixed-use infill are also noted on the map.

> > Neighborhood

ACTIVITY CENTERS



Regional Centers

Citywide

- Palladium
- S. Main Street & Fairfield Rd



Town Centers

15 Minute Walkshed

- Eastchester & Centennial
- Southwest Area
- Hartley/University Pkwy -N. Main Street
- Five Points Jamestown
- MLK Scientific



Neighborhood Centers

5-10 Minute Walkshed

- Wendover Piedmont Pkwy
- **Washington Street**
- Clinard Farms Barrow Road
- 11 Sandy Ridge Clinard Farms
- Westchester Burton
- 13 Old Plank N. Main Street
- 14 Lexington N. Main Street
- 15 Main Street Market Center
- Skeet Club Johnson



Downtown





Streetscape Improvements



Boulevard

Streetscape Improvements

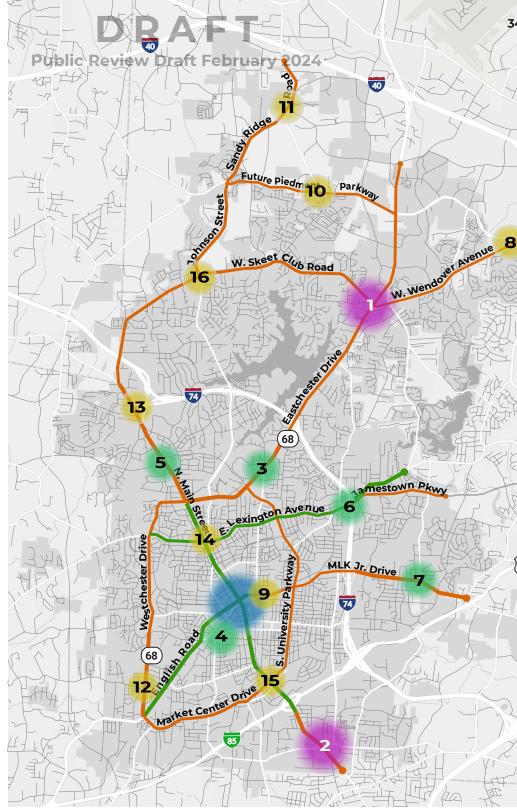


See pages 43-44 for typical cross-sections

Value Per Acre



It is well documented that the value per acre for traditional higher density mixed-use development is typically higher than for singleuse suburban development. The cost of infrastructure along with the ability to get more square footage on fewer acres plays an important role in this added value. The higher value provides additional long-term tax revenue for the city and a higher return on investment for developers.



OUR GROWTH FRAMEWORK

Street

HIGH POINT'S ACTIVITY CENTERS

Regio	nal Center		ommercial district serving much of the City. Buildings can range from 2 to 6 stories le a range of land uses. See following pages for more detail.
0	Palladium		The City's largest and most viable commercial district has a built fabric typical of traditional suburban commercial development – parking lots fronting the right-of-way, a mix of primarily one-story buildings, and virtually 100% reliance on the automobile for accessibility. This provides opportunities to use infill to create a more urban, mixed-use style of development.
2	S. Main Stree Fairfield Rd	t &	The built fabric of this commercial area is very similar to the Palladium, although much older. Like the Palladium, there are opportunities to transform this area into a more mixed-use environment using infill development, especially in the way of incorporating a residential component and better urban design.
Town	Center	typically in	se district serving households within a half-mile radius or 15-minute walk. It Includes a mix of commercial, residential and public services with 2-5 story buildings ti-modal streets. See following pages for more detail.
3	Eastchester I Centennial S		This area offers numerous redevelopment and infill opportunities within the existing strip commercial centers, including near the now vacant Oak Hollow Mall. Consideration should be given to lot consolidation, resolving access issues to Eastchester and Centennial and incorporating a mix of land uses.
4	Southwest A	rea	This industrial area is ripe for adaptive reuse and infill development and has been the subject of several ongoing planning efforts, including the rehabilitation of a former mill building into a small-scale manufacturing hub.
5	Hartley/University Pkwy - N. Main Street		This commercial district includes several big box developments situated around the intersection with large parking lots that could be utilized for residential and mixed-use infill development.
6	Five Points – Jamestown F & I-74	Parkway	This is a relatively large area with undeveloped land and redevelopment opportunities on both sides of I-74 along E. Lexington Avenue/Jamestown Parkway/Greensboro Road. In addition, there are redevelopment opportunities along Jamestown Parkway/Greensboro Road. The City conducted an assessment of this area in 2021 that made recommendations about potential future land uses that should be considered for implementation.
7	Martin Luthe Drive and Sci		This district includes an underutilized shopping center and an abundance of vacant land, both of which offer redevelopment opportunities. It is also characterized as an area that lacks access to fresh foods. Infill development

that provides food access and housing should be a focus.

Neighborhood Center

A compact mixed-use district that primarily serves the surrounding neighborhoods within a 5-to-10-minute walk. The area typically includes 1 to 3 story buildings with a mix of commercial/retail, small office, and residential uses.. See following pages for more detail.

Wendover Avenue & **Piedmont Parkway**

The area near this intersection was the subject of a land use assessment by the City in 2022 that identified the potential for increased residential and mixed-use development.

Washington Street

This street was historically the center for African American commerce and offers infill development opportunities in support of efforts by business owners and long-time residents to make this a viable center of community

Clinard Farms Road & Barrow Road

Generally undeveloped greenfield land surrounded by new residential development, this site should be considered as a small mixed-use development offering commercial services to the nearby residents.

Sandy Ridge Road & **Clinard Farms Road**

As growth continues in the northern section of High Point, a neighborhood center offering daily conveniences for residents in this area should be considered.

Westchester Drive & Burton Avenue

This intersection includes an underutilized and outdated commercial shopping center that offers redevelopment and infill opportunities.

Old Plank Road & **North Main Street** The area could be enhanced with the development of a mixed-used center serving as a gathering place with commercial amenities such as restaurants, convenience groceries, and other supporting uses.

Lexington Avenue & North Main Street

Infill mixed-use development would greatly enhance this already successful neighborhood center that includes several successful small businesses and eating establishments in the Uptowne district. This area would also benefit from streetscape improvements to enhance the walkability of the center.

South Main Street & Market Center Drive

The large parking lots near this intersection could be subdivided and developed as a small, walkable, mixed-use neighborhood center where residents could gather to shop for daily needs and/or visit a restaurant or

Skeet Club Road & Johnson Street

With the development of new townhomes on the northwest corner, the east side of Johnson Street offers opportunities for compact and walkable neighborhood mixed-use. This could include restaurants and/or a pub, upper floor apartments, and other small-scaled commercial amenities that support the daily needs of nearby residents.

Representative **Examples of Each Activity Center Type**







The examples of each activity center type - regional, city, and neighborhood centers - on the following pages are representative only and not intended to be interpreted as literal or final design and/or development requirements. Each representative example includes a description of desired characteristics for the activity center type as well as recommended components for the built fabric and a conceptual rendering illustrating what build-out or redevelopment might look like.

In some cases the concept renderings show new buildings in place of existing buildings and/or businesses. This does not mean that it is recommended that the business go away. It's intended to illustrate one of many potential concepts.

conceptual change in value per acre is provided for each of the representative activity centers.

OUR GROWTH FRAMEWORK

Public Review Draft February 2024

REPRESENTATIVE EXAMPLE

S. MAIN STREET & REGIONAL

Regional centers are generally defined as a major mixed-use or commercial district that serves the entire City and beyond. Typically, buildings range from two to six stories in height and include a range of uses such as big box retail, cinemas, entertainment venues, office space, restaurants, etc. The scale of these centers generally exceeds 100 acres with direct access to a major arterial road in the City.

High Point has two locations that qualify as a regional center. The commercial district, generally defined by the Palladium Shopping Center located near the intersection of Eastchester Drive and Wendover Avenue is an existing commercial power center that has gradually developed over the past decade to become the premier commercial district in High Point.



Representative Concept: S. Main Street & Fairfield Rd.

The aerial photo and rendering to the right illustrate an infill development concept on the large parking lot at the Southwood Square Shopping Center. This center and surrounding development were built in the early 1980s. Despite its age, this commercial district remains quite competitive and is widely supported by residents on the south side of High Point as well as Archdale and Thomasville.

This rendering depicts only a small portion of the regional activity center situated near the intersection of South main Street and Fairfield Road.



Existing Shopping Center Updated and Modernized

Public Gathering

Walkable streets with street furnishings and trees create spaces for gathering

Mixed-use Buildings

Along street frontages - could include retail, commercial, office and residential



Throughout

development

peak parking

opportunities

provides off-

CHARACTER / **CONCEPT IMAGES**

The rendering and images are intended to represent a general concept and are for illustration purpose only.









Unified Circulation

All modes of travel accommodated throughout

Residential **Buildings**

Future residents to support the commercial activity

A Master Plan can work existing buildings into the design and/ or offer new

building space

to existing uses

POTENTIAL

\$52K → \$135K

EXISTING





2 stories \longrightarrow 6 stories

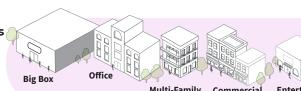
Market Geography

5 mile radius (via auto)

†100 acres

Land

Area



Conceptual Value

Per Acre

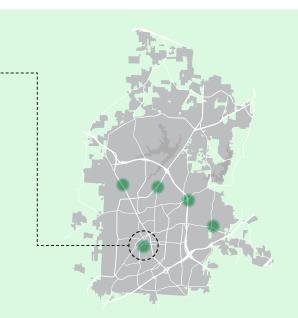
Public Review Draft February 2024

REPRESENTATIVE EXAMPLE

CENTER

A town center is a mixed-use district serving households within a half-mile radius or up to a 15-minute walk. It typically includes a mix of commercial, residential, and employment uses within two- to five-story buildings along multi-modal streets that favor pedestrians and bikes. A town center should have enough housing and services to support public transit. Parks, public squares, and trail connections are also essential components to a successful town center.

Town centers typically range in size from 50 acres to +/-100 acres. In some cases, the size of a town center may exceed the size of a regional center, but the character and urban design components are different. Where a regional center has a much larger geographic range in terms of a customer base, a town center has a smaller and more defined customer base that is generally within easy driving distance or walking/ biking proximity. In addition, the design character of a town center is typically denser, encompasses an urban character, and is fully connected to the surrounding neighborhoods via sidewalks and bike paths.



Representative Concept: Southwest Area

The aerial and rendering to the right illustrate a town center concept for the triangle shaped property bound by West Green Drive, Oak Street, and West Grimes Avenue in the Southwest Area. The City currently owns some of this land and has the opportunity to partner with a developer(s) to see this project realized. This concept is built upon the idea of adaptive reuse of the existing industrial buildings – to maintain the industrial character of the area. Recognizing that this town center location will likely develop incrementally, the buildings demonstrate an eclectic character that allow for different developers/owners to collectively contribute to this center which consists of an interior courtyard with food, pub, and music venues. The City's greenway is proposed to bisect this property and would be a key component to the multimodal fabric envisioned.

CHARACTER / **CONCEPT IMAGES**

The rendering and images are intended to represent a general concept and are for illustration purpose only.







Mid-block

Apartments A variety of types / rents to accommodate a range of lifestyles and affordability

Parking Parking lots should never be located on a corner

_Existing BuildingsDraf A Master Plan

can work existing buildings into the desian

Proposed Commercial Shared-Use Kitchen

Central shared space can be used by everyone to support diverse entrepreneurs to start, grow, and sustain successful food businesses

Parking Location

Parking should be located behind or to the side of buildings





Public Space Central shared space around the

everyone

Greenway The new greenway greenway can is at the be used by center of activity

Proposed

Mixed-use **Buildings**

A variety of buildings/uses could include maker-space, commercial. office and

Compact **Urban Streets**

Throughout the district with streetscape. on-street parking, bike lanes. sharrows, etc.

Townhouses A variety of housing

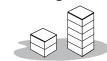
types to accommodate a range of lifestyles and affordability



EXISTING POTENTIAL \$268K→\$697K

Components for all Town Centers could include:

Buildings



Market Geography

1/2 mile radius (15 minute walk)

50 - +100 acres

Land

Area









Small-Scale Flex



2 stories \longrightarrow 5 stories

Urban Fabric

Public Review Draft February 2024

REPRESENTATIVE EXAMPLE

A neighborhood center is a compact mixed-use district that primarily serves the immediately surrounding neighborhoods within a 5- to 10-minute walk. The district typically includes one to three story buildings with a mix of restaurant/retail, small office, and residential uses. Transit stops and small plazas or pocket parks are also common.

Neighborhood centers vary in size depending on the surrounding context. A neighborhood center that includes a couple of small local restaurants and a small plaza for community gathering may be less than ten acres. A neighborhood center configured along a main street might include a number of restaurants, boutique retailers, maybe branch library or branch post office, a park, etc. and could be up to 25+ acres.

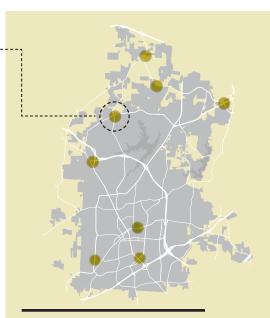
While neighborhood centers may be very small and include only a few buildings, they can often be the most challenging centers to designate geographically. After more than 50 years of use-based zoning in most American communities, we have become accustomed to seeing uses separated - residential neighborhoods separated by a road, at minimum, from even low intensity commercial development that may include small scale retail uses and restaurants. It feels normal and safe...until we visit our friends in a city where a long-time café has existed side-by-side with single family houses surrounding it or a resort community where a local diner sits on one corner of a traditional residential block or we take a trip to Europe where cafes and restaurants are embedded into every neighborhood, by design.

Collaboration with the nearby neighbors is essential to ensure they understand what a neighborhood center is and to safeguard them from any anticipated impacts.

CHARACTER / **CONCEPT IMAGES**

The rendering and images are intended to represent a general concept and are for illustration purpose only.





Representative Concept: Skeet Club and Johnson

The aerial and rendering to the right depict what a neighborhood center at the intersection of Skeet Club and Johnson Road might look like with buildings fronting the intersecting roads creating interior courtyard environments with safe walkable areas. Small-scale mixed-use buildings should reflect the house-scale of the surrounding area with businesses that cater to the needs of the neighborhood. The area should be walkable and bikeable and well landscaped with plenty of green space.





Mixed-use Buildingsview Draft Fel Shared parking Residential / office behind buildings above commercial

/ retail w/outside seating, etc.

make landscape feature

Multi-use Trail Meaderina trail non-motorized users

Pohnson Street



Parking

Townhouses

development

townhouse

Future

Enhanced Intersection

As needed high visibility crosswalks, effective intersection lighting, pedestrian refuge islands,

Complete Streets

An inviting streetscape with facilities that accommodate walking, biking, transit, and driving

Mixed-use **Buildings**

Residential / office above commercial / retail w/outside seating, etc.



Conceptual Value Per Acre

EXISTING POTENTIAL $$68K \longrightarrow $177K$

Components for all Neighborhood Centers could include:

Buildings

Market Geography

1/4 mile radius (10 minute walk)

5-25 acres

Land

Area





1 story \rightarrow 3 stories

Public Review Draft February 2024High Point 2045 Comprehensive Plan

Public Review Draft February 2024

There are two streets types that are important transportation routes through the City that often connect activity centers. When possible, these corridors will accommodate all modes of travel – driving, walking, biking and transit use. Additional development density could also be included along key corridors, specifically portions of Eastchester Drive, Main Street, English Road, and MLK Jr. Drive.

Two street types have been identified that connect activity centers - **Urban Streets** and **Boulevards**.

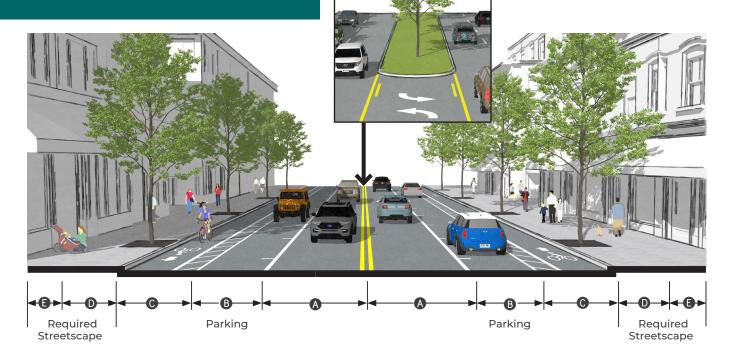


See Activity Centers map on page 34 for locations.

Urban Street

with or without adjacent mixed-use development

In some locations, the urban street might include a two-way-left-turnlane with a planted median. This two-lane street is most appropriate in downtown and the core area where active frontages are prevalent. Depending on need and available right-of-way, parallel or angled on-street parking should be included. Due to high anticipated pedestrian activity, design speeds are kept low. Bicycle space should be provided via buffered bike lanes.



COMPONENT	NOTES
A Travel lane	2 travel lanes that are 10 feet wide.
B On-street parking	Parallel or diagonal, where appropriate.
© Bike space	Buffered bike lanes, where appropriate.
Required Streetscape	In some cases required streetscape will be accommodated outside of the public right-of-way.
Planting zone	Tree pits or tree lawn with a minimum width of 6 ft and street trees 40 ft oncenter.
Pedestrian zone	Pedestrians will be accommodated on an accessible sidewalk [5 ft min.] on both sides of the street.

The cross-sections above are typical and can vary based on context.

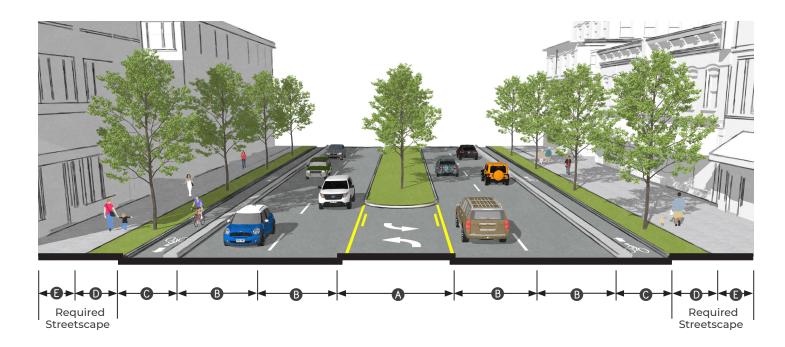
Boulevard

with or without adjacent mixed-use development

Boulevards provide access between neighborhoods and activity centers with a wide-range of land uses, balancing all modes of transportation. Center planted medians are generally provided and often include a two-way-left-turn-lane and a pedestrian refuge. Adjacent development can vary from dense urban mixed-use, especially in some activity centers and as shown below, to typical suburban type development.

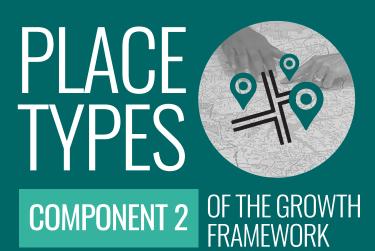
I'm encouraged by this. I have found High Point to be one of the most pedestrian-hostile places I've been and I hope that can change. Adding sidewalks and real bike infrastructure is a great start."

- Public comment from July Open House



	COMPONENT	NOTES
A	Median space	Avenues will typically include center space in the form of a landscape median with a two-way-left-turn-lane as needed.
В	Travel lane	Typically 4 travel lanes that are 10 or 11 ft. wide. If 6 lanes are needed it should be designed to balance all modes.
G	Bike space	On-street bike space as either protected bike lanes or cycle track, where appropriate. An adjacent multi-use trail is an alternative.
R	equired Streetscape	In some cases required streetscape will be accommodated outside of the public right-of-way.
O	Planting zone	Tree lawn with a minimum width of 6 ft and street trees 40 ft on-center. Tree pits could be used in some areas.
•	Pedestrian zone	Pedestrians will be accommodated on both sides of the street with an accessible sidewalk at a width between 5 and 12 ft.

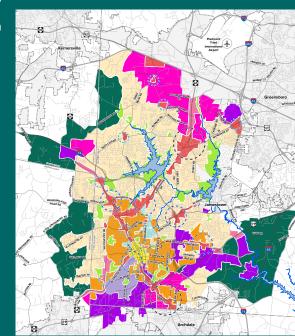
Public Review Draft February 2024



In addition to the Activity Centers described in the previous section, there are other Place Types that help to articulate the vision for High Point's future.

Place Types help shape the future of our communities by focusing on the look and feel of places - their form and character - instead of focusing only on land use.

The Place Types listed on the following pages are located throughout High Point from the City's edge to the downtown. They help people visualize the various forms that development can take and to describe the future for the community.



A map depicting the general locations for Place Types, including the Activity Centers, can be found on page 50. Over time, additional locations for some place types might emerge and the edges of some PAGE 50 might shift.

Suburban Edge / Rural







Suburban Edge / Rural generally consists of single-family homes and farms on large lots. Scattered clustered subdivisions and developments may be found in some areas. This place type often includes open fields, hedgerows, woodlands, and streams, as well as accessory buildings, such as barns. Single-family houses are situated on lots of 5 acre or more. Roadways are often winding and curvilinear with sensitivity to topography and other natural features such as stream corridors and wooded lots.

Primary uses: large lot single-family detached, preserved open space

Secondary uses: commercial farming activities, cluster subdivisions, religious institutions

Transportation & Infrastructure: curvilinear pattern, sparse road network. limited to no access to transit. trails and greenways

Suburban Neighborhood Urban Neighborhood







Suburban Neighborhood has a predominantly low intensity, single-family detached, residential development pattern with a range of 3-7 housing units per acre. Some moderate density residential development, such as small lot houses or attached townhomes, may exist, but are typically located on a major street. Infill development should generally maintain the existing development

Primary uses: single-family detached

Secondary uses: townhomes (with limited massing of up to 4 units per building), duplex, triplex, quadplex, accessory dwelling units ADUs), public/ institutional uses such as schools, places of worship, library branches, etc.

Transportation & Infrastructure: curvilinear, new development provides for future connections to adjacent streets, limited to no access to transit, sidewalks on both sides of the street connecting to the larger city network when possible



DRAFT





Urban Neighborhoods have a traditional grid or interconnected development pattern that includes a mix of single-story and two-story single-family detached to small to moderate-scale multi-family residential development along a well-connected street network. Lot sizes are typically smaller than in the Suburban Neighborhoods and may vary within blocks. Moderate intensity infill development on sites adjacent to existing residential uses should maintain the existing lot width, setbacks, building massing and height. Densities generally range from 5-16+ dwelling units per acre.

Primary uses: single-family detached and duplex

Secondary uses: townhomes, triplex, quadplex, accessory dwelling units ADUs), public/institutional uses such as schools, places of worship, library branches, etc.

Transportation & Infrastructure: rectilinear street pattern / blocks, variety of transportation modes - auto, bike, pedestrian, access to transit from adjacent corridors, sidewalks on both

sides of the street

Mixed Employment Center







Mixed Employment Centers often consist of sites with large footprint buildings and surface parking lots that accommodate warehousing and distribution, manufacturing, light industry, and flex office space. Distribution centers and industrial parks are generally located adjacent to major highway and freight facilities to capitalize on distribution and delivery efficiencies. Open space is generally dedicated to surface parking, circulation, and stormwater management. Truck-loading bays / docks are common.

Primary uses: distribution, warehousing, wholesaling, light manufacturing, offices

Secondary uses: multi-family residential, commercial/retail uses

Transportation & Infrastructure: mixed street network, large block pattern, large sites with multiple buildings often have an internal network of streets, access to highways and interstates, may include internal sidewalks, bikes routes, greenways, and transit stops.

Transitional Industrial

OUR GROWTH FRAMEWORK







Transitional Industrial are former active industrial districts that are transitioning to mixed-use. Older industrial structures have been or will be adaptively reused for new purposes. They tend to be live-work districts where housing and workplaces are near each other, providing residents with convenient access to employment. They typically include a mix of makerspace, light manufacturing, assembly, and design-oriented services, along with multi-family residential and commercial uses. Industrial facilities in these areas do not include uses that handle hazardous materials or cause pollution, odors, excessive light, or heavy truck traffic. The Transitional Industrial areas typically have smaller buildings than the Mixed Employment Centers and Heavy Industrial place types. Parks, plazas, and neighborhoodserving retail enhance the character and livability of the area.

Primary uses: live-work, light industrial, makerspace

Secondary uses: multi-family residential, commercial/retail uses

Transportation & Infrastructure:

rectilinear street pattern, walkable blocks, variety of transportation modes auto, bike, pedestrian, access to transit, sidewalks on both sides of the street, access to greenways and trails

General Industrial







General Industrial supports a variety of processing, production, and manufacturing uses. Unlike the Mixed Employment Center and Transitional Industrial place types, General Industrial includes warehousing, industrial parks, and light manufacturing, as well as heavy industrial production. The latter are not located near residential areas. Lot sizes are typically greater than 2 acres and buildings are often larger than those in the Transitional Industrial place types.

Primary uses: light and heavy industrial

Secondary uses: commercial specifically related to the primary use

Transportation & Infrastructure: mixed street network, large block pattern, access to highways and interstates, may include internal sidewalks, bikes routes and transit stops.

Campus -Institutional







Campus - Institutional is typically characterized by one major activity such as educational, or medical. Campuses are often very large sites developed based on a master plan that organizes streets, buildings, pedestrian networks, open spaces, and parking in a unified manner. Campuses often have clearly defined edges delineated with gateways, which might include signs and landscape that distinguish them from adjacent place types. Buildings and uses on the edge of a Campus-Institutional step down in height and intensity when adjacent to residential areas. Campuses are major employment and activity centers.

Primary uses: educational, medical

Secondary uses: retail and food services, multi-family

Transportation & Infrastructure: mixed street network and block pattern, large sites with multiple buildings and internal multimodal facilities for autos, bicyclists, pedestrians, and transit users that connects to the larger city-wide network

Downtown







Downtown is High Point's central business district. It is a dense urban area that contains a mix of uses both vertically and horizontally. Compact multimodal streets are the primary public space with trees and amenities to create a quality urban experience for all users. All development is pedestrianoriented and designed to actively engage streets, parks, plazas, and other public spaces.

Primary uses: office, service. commercial / retail, entertainment, cultural, government, civic, light manufacturing, and multi-family residential

Secondary uses: those that support the primary uses and do not detract from quality of place and economic vitality of downtown

Transportation & Infrastructure: rectilinear street pattern / walkable blocks, variety of transportation modes - auto, bike, pedestrian, access to transit, sidewalks on both sides of the street, on-street parking

Mixed-Use Corridor/ Center



DRAFT





Mixed-use Corridors/Centers are commercial corridors, or centers, that are transitioning to a denser and pedestrian-friendly pattern with multi-story buildings, rear or side yard parking, consolidated curb cuts, and a mix of commercial, residential and office uses. Due to their intensity, Mixed-use Corridors/Centers are also usually located along transit routes and are designed to reduce auto trips as a result of the development pattern. New developments provide a network of new streets and sidewalks providing circulation both within the site and to adjacent neighborhoods.

Primary uses: commercial, multi-family residential. office

Secondary uses: live-work units, recreation, and entertainment

Transportation & Infrastructure: rectilinear street pattern, walkable blocks, variety of transportation modes - auto, bike, pedestrian, access to transit, sidewalks on both sides of the street

Protection Zones: All designated gateway corridors and associated land use and/or design requirements shall take precedence

Suburban Corridor/Center







Suburban Corridors/Centers are located along major commercial streets and differ from Mixed-use Corridors/ Centers. Adjacent development tends to be spread out and businesses serve a large geographic area and are primarily accessed by car. Buildings tend to be single-story and use with deep setbacks from the street. Sites are well landscaped and often include convenience parking near the front of the buildings with large lots to the side or rear. Types of businesses found along Suburban Corridors / Centers range from stand-alone restaurants / stores to shopping centers with multiple tenants, to medical centers, to multistory office buildings and hotels.

Primary uses: multi-family, offices, restaurants, personal services, medical facilities, auto-oriented services, lodging

Secondary uses: retail, self-storage, recreation, and entertainment

Transportation & Infrastructure: rectilinear street pattern, typically 3–5

lanes with no on-street parking or bike facilities, sidewalks on both sides, crosswalks at major intersections

Protection Zones: All designated gateway corridors and associated land use and/or design requirements shall take precedence



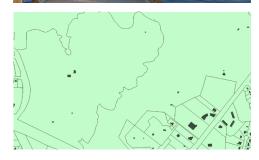
DRAFT

OUR GROWTH FRAMEWORK

Parks – Green Space







Parks – Green Space includes areas that are intended to remain as parks or public green space in perpetuity. These places make significant contributions to the quality of life of residents and visitors by providing places to gather and recreate, and further the environmental quality of our city. These include, but are not limited to wooded lots, waterways, trails and greenway corridors, watershed protection and wildlife habitats.

Primary uses: parks, plazas, preserved open space, greenways, trails, flood plains

Secondary uses: support services specifically related to the primary use

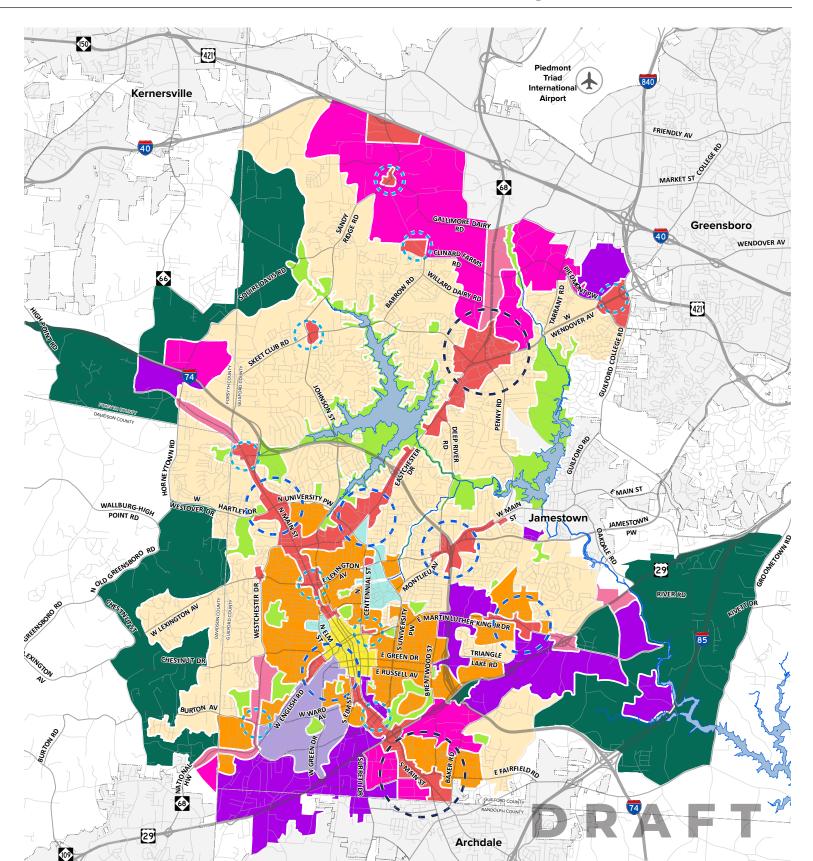
Transportation & Infrastructure: trail and greenway systems, large stormwater management facilities, watershed protection

PLACE TYPES MAP

The place types map illustrates the recommended pattern for development in High Point based upon the planning principles and growth framework presented in this comprehensive plan. While adherence to this map is important to carry out the vision of the plan, there may be site considerations related to topography, the environmental conditions, or the type and/or quality of adjacent infrastructure that necessitate a more detailed review to determine whether a proposed use or zoning designation is in conformance with this comprehensive plan. When considering a proposed use or zoning designation, the following conditions must be addressed:

- The proposal must be consistent with the comprehensive plan's overall vision and policy direction.
- The use or designation being considered must meet the planning principles outlined in the comprehensive plan.
- The proposal should support one or more of the comprehensive plan's fifteen strategic initiatives.
- The proposed use or designation should be included within the primary or secondary uses for the place type in that location on the map.
- If the proposed use or designation does not specifically meet the primary or secondary uses defined for the mapped place type, and is located on the edge of a mapped place type, do the benefits of the proposal outweigh any potential impacts? Consideration of the following is required:
- Is the use or designation more intense than what is typically allowed in the place type? If so, what mitigation measures are necessary to ensure nearby uses are protected?
- Does the proposal address a compelling community interest?
- Would the proposed use or designation negatively alter the character of the mapped place type?





OUR GROWTH FRAMEWORK

OPEN SPACE PRESERVATION



COMPONENT 3 OF THE GROWTH FRAMEWORK

The preservation of open space, agricultural land, viewsheds, and land with the potential for future recreational amenities is as much a part of the growth framework as are the activity centers.

Growth is a function of supply and demand for land and, over the course of the past fifty years, the City's boundary has gradually expanded to the north and northwest.

Piecemeal growth determined by a series of annexations has made park planning and open space protection a continual game of catch-up. Despite this, the City's Parks and Recreation Department has done a good job to secure parkland and/or to protect natural resources or conservation lands such as wetlands, stream sheds, etc. The 2018 Parks & Recreation Comprehensive Master Plan indicates the City currently has 12.2 acres of parkland per 1,000 residents, just slightly below the benchmark average of 13.1 acres per 1,000 residents.

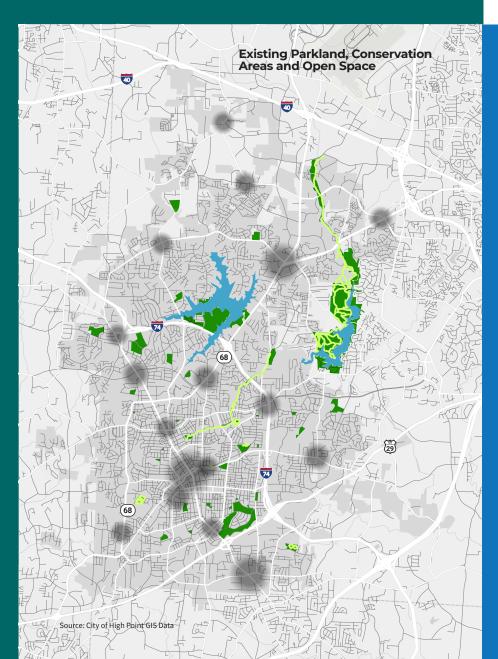
LEGEND






Activity Centers

Current greenways





The 2018 Parks & **Recreation Master Plan** includes the following recommendations:



- Develop a site master plan for High Point City Lake Park
- Construct a total of 29 miles of trails and greenways as resources allow
- Implement the Westchester Park Master Plan



With 60% of the community strongly supportive of the preservation and acquisition of open space for either passive or active recreational needs, there is an urgency to begin this work.

As the City continues to grow at a 10% rate per decade, available land is quickly disappearing. Recognizing this, the community was presented with the following questions at a series of public open houses and an online survey.

While community support for additional building heights and density in the activity centers will generate increased property taxes over time to help pay for open space, land is a finite resource that appreciates in value annually as development in and around the City continues.

Would you prefer to see the City fund open space preservation and acquisition as part of a line item in the General Fund or consider a bond for open space?

- **66** I would prefer the City issue a bond for open space preservation and acquisition. If we wait too long, it will all be gone."
- Both, we need immediate funds and ongoing funds."

ff I would prefer a line item in the General Fund, similar to how we fund streets, sidewalks and other important projects. I understand this would be an annual contribution."



I would prefer a line item in the General Fund, similar to how we fund streets, sidewalks and other important projects. I understand this would be an annual contribution.



I would prefer the City issue a bond for open space preservation and acquisition. If we wait too long, it will be gone.



Both, we need immediate funds and ongoing funds.



funding option.

Public Review Draft February 2024High Point 2045 Comprehensive Plan

Public Review Draft February 2024

DRAFT

Preservation of Land in the Planning Area

The community recommended a 'major course correction' relative to how High Point will grow from this point forward. The Planning Area is the area the City plans for as part of its longrange planning. It includes more than 20,000 acres within the four surrounding counties of Guilford, Davidson, Randolph. and Forsyth. Approximately 6,000 acres within the Planning Area are generally designated agriculture, open space, natural conservation/resource, or vacant and should be targeted for preservation.

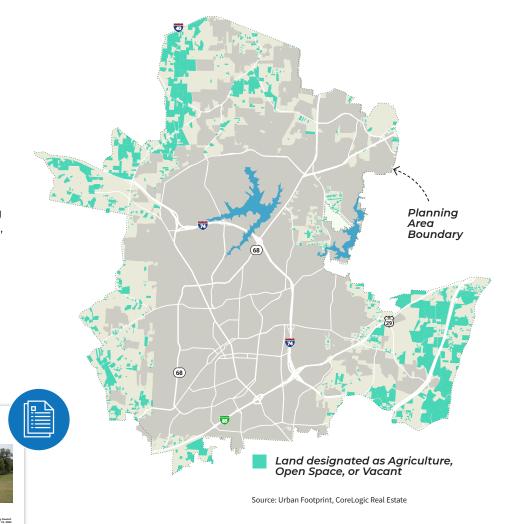
FROM THE NORTHEAST **DAVIDSON AREA PLAN**

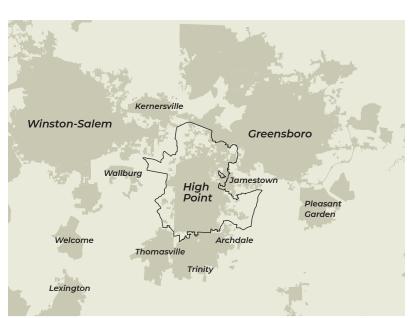
The Northeast area has a number of attractive environmental features including rolling hills, forested sections and several sizable streams. As development

encroaches on these features, there is a growing concern that something of great value will be lost and

the rural character of the area diminished.

The Planning Area presents an opportunity for a greenbelt that surrounds High Point and creates natural open space between the City and the neighboring cities' boundaries. At present, the boundaries of nearby cities are irregularly shaped alongside High Point's boundary which results in a lack of definition and authenticity for each. A greenbelt around the City, where still possible, would provide the essential geographic separation to create a sense of entry, a gateway of sorts, into High Point.





Source: Urban Footprint, CoreLogic Real Estate

CATEGORIES OF TOOLS TO PRESERVE LAND

Open space preservation strategies typically fall into one of three different categories - planning, regulation, and acquisition





PLANNING

Identify important natural resources, preserved lands, and linkages

GIS mapping can be used to identify and target land for future preservation.

Educational campaigns inform citizens, and local officials, of the benefits of open space preservation.

Development and design tools such as conservation subdivision design, clustering, and planned developments can be incorporated into zoning ordinances to preserve private land.



REGULATION

Use of local ordinances and state laws to protect important natural resources and lands that surround preserved areas

Where acquisition of land for permanent preservation is unlikely. large lot or agricultural zoning designation, will ensure preservation of private land while allowing use of the property.

A "Voluntary Agricultural District" program provides tax advantages for property owners who voluntarily initiate farmland protection on their property.

Overlay ordinances can be used to protect specific resources such as steep slopes, stream corridors, water supply watersheds, and critical habitat.

A transfer of development rights program (TDR) allows owners of agriculture/open space lots to sell density to property owners where development and density are desired.



ACQUISITION

Obtain land through purchase or donation; includes purchase of full title, development rights and/or conservation easements

Open space bonds or open space sales tax create significant funding sources specifically dedicated to land acquisition.

The establishment of an Open Space Committee can create a group of local open space champions to lead a grassroots fundraising campaign.

Coordination with and support of the regional land conservancy provides partnership opportunities to expand local open space efforts beyond local boundaries.

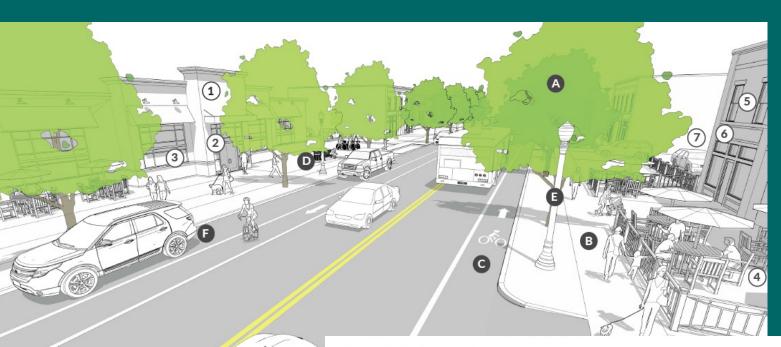
Coordination and collaboration with the surrounding jurisdictions.

OUR GROWTH FRAMEWORK

URBAN DESIGN

COMPONENT 4 OF THE GROWTH FRAMEWORK





Urban form is fundamental to the growth framework in High Point

For High Point to achieve many of its community's goals, it will require a physical form that is not currently found outside of downtown.

Much of the City exhibits typical autocentric suburban design where the focus is on moving automobiles. It is difficult to get around without a car. Land uses are separated, and along most corridors, strip commercial centers and other buildings are setback far from the street with parking lots abutting the public realm. Continued growth while making significant progress on High Point's priorities will not be possible if this pattern continues.

Private Realm Components

- (1) Buildings that engage the street
- Entrances that front the street
- First floor transparency
- Pedestrian oriented first floor uses (e.g. restaurant)
- (5) Upper floor residential and office uses
- Articulated building facades
- (7) Parking at the side or rear of buildings

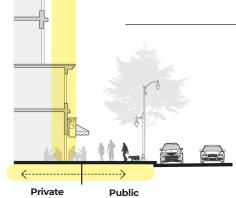
Public Realm Components

- Street trees
- Sidewalks (5'-12')
- Bike lanes or sharrows
- O Street furniture (e.g. benches)
- Pedestrian level lighting
- On-street parking

High Point must look, feel, and function like traditional urban space. This requires the thoughtful integration of numerous ingredients, from street design to the placement of parking to the ways that buildings engage the public right-of-way.

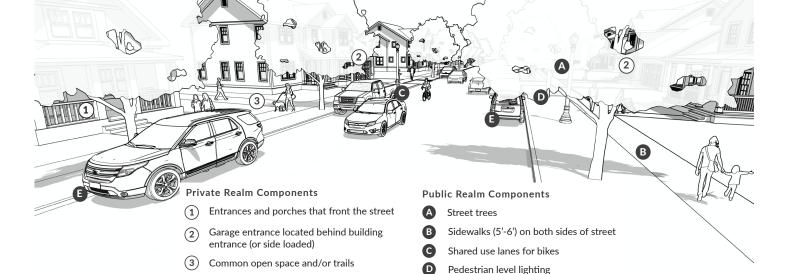
DRAFT

Public Review Draft February 2024High Point 2045 Comprehensive Plan



For a city to have vibrancy and sense of place, it is crucial that it has great streets

The public realm (streets and other public spaces) and the private realm (buildings and other private space) must seamlessly integrate. The treatment of this "interface" between the public and private realms is a key ingredient in great streets. This is true for both commercial / mixed-use and neighborhood streets, in both a suburban and urban context...



Neighborhood Design

The design of streets and the integration of the public and private realms is as important in neighborhoods as it is in mixed-use areas. Streets with sidewalks accessible to everyone along with street trees, lighting, and landscaping can make a neighborhood feel safe and inviting. When combined with a mix of architectural styles and housing types new neighborhoods can develop a sense of place and authenticity that is often only associated with older established neighborhoods.



On-street parking





A walkable neighborhood with homes fronting a public green in Baldwin Park, Florida

High Point is not alone

Cities across the country have committed to developing authentic urban form for new mixed-use centers and corridors. Austin, Columbus, and Carmel are just a few that have developed new urban neighborhoods and districts with an integrated transportation, land use, and urban design approach. They established goals through planning processes, updated land development regulations, and set high standards. Contrary to common criticism, developers often embrace this approach when combined with a by-right development review process. A by-right process would grant approval for projects that comply with the development standards without a discretionary review process. It brings certainty to the review process and more certainty equals less risk. This not only benefits those who are building things but also cities and their residents by bringing predictability and authenticity to new urban development.





OUR WAY FORWARD





Core **Values**

Planning Principles





Community Driven **Outcomes**



Strategic **Initiatives**

Section 4 lays the groundwork for implementation of HP2045 by outlining a tiered approach to ensure this comprehensive plan is fully executed over the course of the next fifteen to twenty years. It's a daunting task and one that

requires the full support of the City Council, the Planning and Zoning Commission and all departments within City Hall. It's not solely a responsibility of the Planning Department, its implementation will require the efforts of all departments under the leadership of the Planning and Zoning Commission, City Council and the continued support of the community.

High Point is at a turning point – go the way of typical American communities and continue to grow outward in response to developer driven annexation requests or take control of the next twenty years of growth by directing development inward toward walkable activity centers? It sounds easy, but it's not. While public input has been overwhelmingly supportive of this growth framework to date, future public hearings before the Planning and Zoning Commission and City Council will very likely face market and development pressure to approve a typical suburban development to meet the City's housing needs. A business-as-usual approach will not result in highquality affordable units within the City. High Point must play the long game and drive growth inward to the proposed activity centers which will allow for a variety of housing types and mixed-use development opportunities.

Strategic Framework for Implementation and Ongoing Plan Refinement

HP2045 serves as the umbrella plan for all other planning and policy recommendations that relate to physical development in the public and private realm. High Point has a history of commissioning several quality plans in any given year. The quality and value of several of these plans cannot be overstated. Unfortunately, too many of the recommendations included in these documents have never been implemented. It's unclear the reasons for inaction – lack of funding, absence of a 'champion,' insufficient City Council support, an overwhelming number of unprioritized recommendations, etc. - but there is certainly an identified problem getting recommended projects to completion. As a result, the strategic framework for implementation that is at the heart of Section 4 includes only the necessary actions to ensure the goals of the comprehensive plan are fully implemented. Additionally, components and/ or unfulfilled recommendations from prior planning documents are incorporated into this section so that they are managed, funded, and completed.

IMPLEMENTATION TASK FORCE

For High Point to succeed at implementing High Point 2045 it must remain at the forefront of mind. It must become part of doing business in every relevant City department and it must have someone or something holding people accountable. The HP2045 Implementation Task Force is a broad-based coalition of public, non-profit, and private entities all pulling in the same direction and supporting one another.

The organization of the Task Force is yet to be determined. Conceptually, it's one large group with representation from each relevant City department along with other key private and non-forprofit organizations. Sub-committees for each of the three priority areas could be created and involve only those representatives necessary for that priority area. Some representatives could be

Development

Other key people/

Strategic initiatives refer to carefully planned actions or projects that the City will need to undertake to achieve this plan's desired outcomes for each of the Big Things. These initiatives are purposefully designed to bring about significant changes, improvements, and/or advancements that demonstrate incremental progress along each stage of implementation until the initiative has been fully

These initiatives are characterized by their alignment with the broader strategic vision for the City and will require collaboration among many City departments - an endeavor that will require City staff to play an outsized role and will demand significant resources, including funding to ensure success. Moreover, the public, private, and nonprofit sectors will need to collaborate in ways that may feel uncomfortable at first, but should become normalized over time.



Cultivate a Sense of Community and Unity

Recognize and develop strategies to overcome the disparities that divide our City.



Strengthen the Sense of Place and Economic Vitality of Downtown

Do what is necessary to create a vibrant downtown that coexists with the Market.



60

Diversify and Integrate Housing with Other Land Uses and Transportation Options

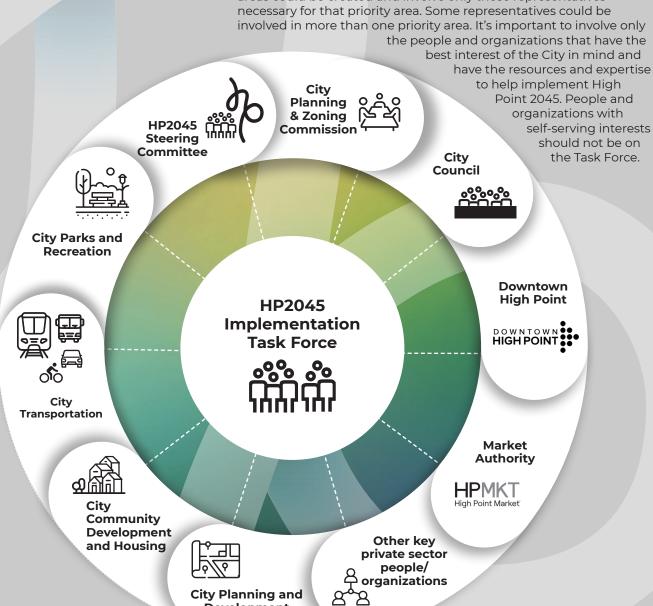
Look for opportunities to diversify housing options and create mixed-use activity centers while developing transportation networks for all users.

- **Focused Investment in** the Activity Centers
- **Fund Community Development and** Housing
- **Create a Community Reinvestment Fund**
- **Revitalize Washington Street as a Catalyst Neighborhood Center**
- **Collaborate with Partners to Revitalize** the Southwest Area

- Geographically **Focused Investment**
- Economic Development **Incentives for Downtown Housing**
- **Connect to Core Neighborhoods** with Streetscape **Improvements**
- Collaboration with **Local and Regional Partners**
- **Downtown Branding**



- **Initiate a Multifaceted** Approach to **Diversifying Housing**
- **Complete Streets and Transit Options**
- Connect the City by **Completing Sidewalks**
- **Develop a Greenbelt Program**



OUR WAY FORWARD

DRAFT



Community Driven Outcomes

High Point's status as an economic and cultural hub of the Piedmont Triad has strengthened, with businesses and households routinely choosing High Point over Greensboro and Winston-Salem.

The sense of a north/ south divide in the City has diminished and socioeconomic gaps have narrowed.

New housing and businesses are springing up on previously vacant lots in neighborhoods that haven't experienced development in a long time.

Strategic Initiatives

At every stage of public outreach during this comprehensive planning process, residents from the northern and southern neighborhoods were very clear - the City of High Point feels like two cities or, in some cases, three or four cities. In other words, the City feels divided economically, socially, racially, and visually. In a strange and unforeseen way, recognition of this division (these divisions) united the community. Collectively, the residents prioritized correcting this divide as a Big Thing that the comprehensive plan should address.

Sometimes quality of life can be hard to measure but a simple drive through northern High Point and southern High Point provides a distinct scale that quickly confirms significant differences - condition of housing, quality of road and sidewalk infrastructure, number of vacant or abandoned structures, and so on. The initiatives recommended in this section are designed to begin to meaningfully move the needle to quarantee improvements in the quality of life for the City's residents, specifically those who live in south High Point.

- Focused Investment in the Activity Centers
- **Fund Community Development and** Housing
- **Create a Community** Reinvestment Fund
- **Revitalize Washington** Street as a Catalyst **Neighborhood Center**
- **Collaborate with** Partners to Revitalize the **Southwest Area**



from April Open House

Create an incentive package for the redevelopment or development of all identified activity centers

The activity centers discussed in the Growth Framework section will require more than new zoning regulations to allow for mixeduse development and significantly reduced setbacks. A public-private partnership approach will absolutely be necessary to realize the desired mixed-use development in the activity centers the private sector will not lead this effort without public incentives. The City has had a series of successful projects in the downtown area – Truist Point ballpark, Congdon Yards, etc. – using a similar partnership approach in conjunction with a toolbox of economic incentives. It should be emphasized that development, and redevelopment in particular, can be messy. It is not a linear process but rather a series of hits and misses which mandates a complete set of incentives available from the City.

The following tools should be deployed for use in all activity centers, in particular for those designated activity centers that will require redevelopment.

■ "Synthetic" Tax Increment Financing (TIF)

Tax increment financing is a mechanism for capturing the future tax benefits of real estate improvements, in order to pay for the present cost of those improvements. It can be used to channel funding toward improvements in distressed or underdeveloped areas where development would not otherwise occur. North Carolina does not allow for "typical" TIF districts but many jurisdictions use "synthetic" TIF.

According to Kara Millonzi who wrote the following in an article for the Coates' Canons NC Local Government Law: legally there is no difference between a "regular" tax increment financing district and one that is referred to as a "synthetic" TIF. The use of the term "synthetic" TIF is basically a marketing strategy. It is a transparent way to indicate that a NC city intends to repay the loan using new revenue generated from increased property values due to new development in the area, rather than from existing revenue or from new revenue generated through increased property tax rates.

Many developers understand TIF and are accustomed to working with cities that offer this financing tool. "Synthetic" TIF district designation for the activity centers would allow the City of High Point to compete for developers that have come to expect this incentive.

"Redevelopment Area Designation as a **Development Financing District (DFD)**

Chapter 160A, Article 22, of the North Carolina state code allows cities to create a redevelopment commission that has the authority to assess properties for designation as a redevelopment area subject to their review of site-specific criteria. The Planning and Zoning Commission is required to review the redevelopment commission's recommendation and certify that the area in question is in conformance with the comprehensive plan and then recommend to the City Council for final approval. Any proposed development financing tools or instruments must be approved by the state's Local Government Commission. The designation of the activity centers in this comprehensive plan makes this process relatively straightforward for the Planning and Zoning Commission and City Council.

The benefits of redevelopment area designation include bonding authority for infrastructure or land acquisition and the use of any allowable debt financing instruments available to the City. This gives the City considerable flexibility to partner with a private land owner or developer financially.

Cities are limited to a maximum of 5% of their land area that can be designated as Development Financing Districts. The seventeen activity centers equate to approximately 1,000 acres of land or +/-3% of the City's land area (excluding rights-of-way) and, therefore, meet this threshold.

■ Municipal Services District (MSD)

Municipal Service Districts are special tax districts that are allowed under state legislation. The High Point City Council, in coordination with the property owners in the activity center, can approve a tax increase for the defined activity center. The additional tax revenue can be used to fund improvements to public rightof-way areas and other projects determined by the activity center's property owners. Projects could include unique lighting, gateway signs, landscaping, etc. - things that generally enhance the character of the activity centers and that are not normally provided by the City.



Implementation Timeline 2030



Milestone

All Activity Centers that need a TIF or DFD or MSD designation will have it in place and development/redevelopment projects have commenced

OUR WAY FORWARD

DRAFT

Fund Community Development and Housing

Undertake a citywide market analysis and housing plan for the core neighborhoods to help inform housing, development, and neighborhood investment strategies. The nature of the City's housing market - the strength of its demand, the number and type of households, the financial characteristics of those households - has important effects on the City's economic health, its fiscal health, and its quality of life for residents. Moreover, the housing market is not a fully independent component of the community's broader social and economic structure - the implications of neighborhoods in decline are broad.

The **2016 Market** Segmentation and Taraeted Revitalization

plan provided an excellent assessment of the core neighborhoods but that was almost a decade ago. It provides a baseline for comparison purposes and will inform various aspects of the new plan. The following are necessary, in some cases ancillary, components for this effort to be successful.

Market Segmentation & Targeted Revitalization GREENSBORO

Market Segmentation and Targeted Revitalization (2016)

Consider restructuring, integrating, and/or streamlining coordination between the Community Development

and Housing Department (CD&H) and the Planning and Development Department (P&D) to jointly manage this project.

A detailed market analysis and housing study will require the time and expertise of both departments. A project that is co-

The adopted 2007 Core City Plan - Master Plan

High Point Core City Plan

Master Plan

managed will be much more likely to obtain city funding for completion and implementation.

■ The Community Development and Housing Department receives an annual allocation of \$600,000 from the City Council to carry out neighborhood clean-up activities. For true neighborhood revitalization to occur, this number would need to be closer to \$2.5 million.

A majority of the \$600,000 is dedicated to lawn maintenance and other 'fixes' that are closely associated with code enforcement issues; only a small percentage of these funds are actually assigned to significant neighborhood and housing revitalization efforts. This work is necessary but not sufficient to achieve notable improvements in the quality of life in targeted neighborhoods.

The City and the CDH Department should collaborate with and support local nonprofit agencies that serve communities in need. Specifically, a multi-agency approach to address the City's ongoing need for permanent supportive housing could serve as an inaugural project.

Prior to the completion of this work, the City should consider expanding upon the Core City Homebuyer Incentive Program with the addition of a city-funded grant program to award up to \$10,000 to qualified first-time homeowners to apply toward the acquisition of land for a new home. This will help to incentivize infill development on vacant lots – a necessary component of a healthy neighborhood.

The program currently offers up to \$7,500 for acquisition of a house in the Core City. This amount should be assessed to determine if it is actually enough to encourage likely homeowners to invest in the core neighborhoods.



Implementation Timeline 2025-2027



Milestone

Completion of a comprehensive market study and housing plan has been completed and adopted. See Implementation Table for details on pg 85

Create a Community Reinvestment Fund (CRF) or revolving loan fund and ensure annual funding allocations based on need

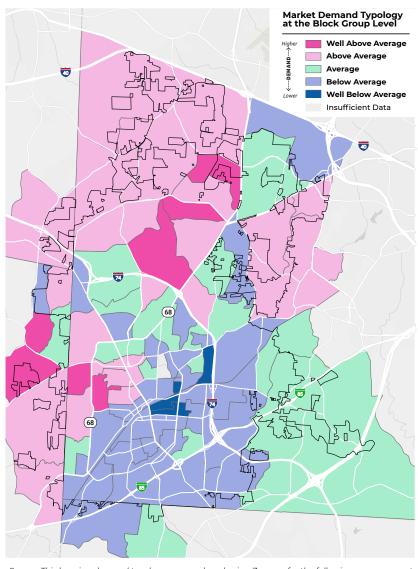
Years of minimal investment in the City's neighborhoods has taken its toll, particularly for the core neighborhoods and those neighborhoods generally located south of the downtown area (or south/southeast of the rail line).

These neighborhoods suffer from a combination of low household incomes, lack of development activity, and a low rate of home ownership. Market demand is weak in this area and will require municipal intervention.

By contrast, neighborhoods to the north generally have higher median household incomes. Despite this, there remain neighborhoods to the north that exhibit similar patterns of weak market demand.

A Community Reinvestment Fund should be a line item in the City's general fund with distribution to Census Tracts based on need. Its structure and guardrails should be created with input from City department leaders and the Citizens Advisory Committee (CAC) to tailor a fund that addresses the varied needs of each census tract. Use of the funds should be with input from City department leaders. Participatory Budgeting where neighborhood residents are allowed to vote on small projects, has been used in Greensboro and could be an option for consideration for the CRF. Possible municipal investment opportunities might range from homeowner rehabilitation grants or loans to similar incentives for landlords to update outdated apartment complexes. The CRF should be flexible enough to also consider funding for park or other recreational amenities, sidewalks and/or trails, or even basic road and infrastructure needs.

The City should also create and fund a revolving loan fund that includes private sector investors as well as non-profit organizations.



Source: This housing demand typology was produced using Z-scores for the following measurements of demand from the Census Bureau ACS 2021 5-year estimates: median home value, median gross rent, chronic vacancy (or, "vacant, other"), median family income, and the concentration of useholds receiving SSI and/or public assistance



The City's current budget, **Proposed Budget FY 23 - 24**, includes Strategic Priorities that specifically reference reducing blight and increasing the quality and quantity of housing within the City.



Implementation Timeline 2028



Community Reinvestment Fund (CRF) operational and monetized by 2028 and fund distribution has begun in

DRAFT

Public Review Draft February 2024High Point 2045 Comprehensive Plan

DRAFT

Public Review Draft February 2024




Revitalize Washington Street as a catalyst neighborhood center

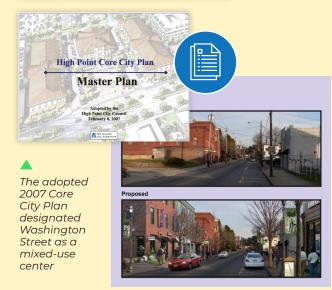
The Washington Street business district – the stretch between North Centennial Street and Gaylord Court - was once High Point's "Black downtown" prior to desegregation and served as the economic and cultural hub of the African American community. Today the area suffers from a lack of investment and many of the buildings along the four-block corridor have been lost to demolition. This general deterioration has been decades in the making. The City of High Point recognized the need to coordinate with business and neighborhood leaders in this district to initiate efforts to revitalize the area in 2008 and created a detailed plan – the Washington Drive District Plan – that included recommended actions to stem the decline and incentivize the rehabilitation of the historic structures before additional buildings were lost. Unfortunately, while the 2008 plan was (and is) an excellent planning document, there was very little execution on the part of the City to ensure the recommended actions were implemented.

As part of this comprehensive planning effort, Washington Street has been designated as a neighborhood activity center - an area where the City will focus planning/zoning and development efforts, combined with economic incentives, to create a viable mixed-use center.

In addition to the recommended designation as an activity center, Washington Street was officially designated as a local historic district in late 2023. This will help to ensure the protection of the many important structures that create the unique character of the district. The Shops on Washington Street Project is also an existing program that is working well and should continue to support this district.

Many of the recommended actions included in the **2008 Washington Drive District Plan** remain perfectly suited for implementation today. But time is of the essence. A lack of action by the City as part of this planning effort will further undermine the residents' and business owners' trust in local government. In actuality, designating the Washington Street district as a neighborhood center offers the City and the residents an opportunity to partner on this catalyst activity center project to realize a synergistic solution - the successful revitalization of this neighborhood center while also instilling confidence inside City Hall that they have the capacity to pivot from a reactive regulatory position to a proactive partner that can produce tangible results. The City has demonstrated similar prowess in and around the Truist Point social district's revitalization efforts. This would be a similar effort, but at a reduced scale. It is notable that the Chamber's THRIVE Program has demonstrated significant success over the past few years and could play a role in the revitalization of the Washington Street business district.





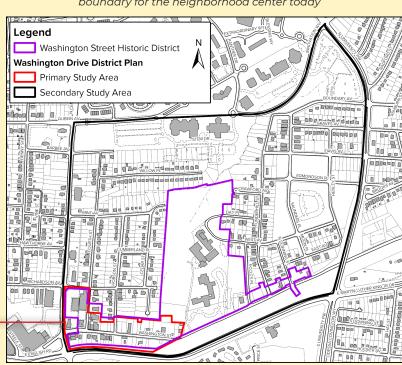


- Proposed Black Box Theatre (Fuller Architecture, Inc.)
- The D-UP Stem Gym and Arts Complex (Fuller Architecture, Inc.)





▲ The Primary Area identified in the 2008 Washington Drive District Plan remains the recommended boundary for the neighborhood center today



▲ Washington Street Neighborhood or Secondary Area as identified in the 2008 Washington Drive District Plan




Implementation Timeline 2025- 2030



New funding programs in place by 2025, D-UP Stem Gym and Arts Complex and Black Box Theatre are complete by 2027, and the CDC is monetized and operation by 2030

Steps to Success

- Coordinate closely with the Washington Street business owners and residents to ensure their voices are heard and to capitalize upon their initial successes - the proposed Black Box Theatre on the site of the former Kilby Hotel, the proposed D-UP Stem Gym and Arts Complex on the site of the former American Lighting Company site, the opening of new businesses, and ongoing rehab work along the street, etc.
- Employ the funding recommendations included in the 2008 Washington Drive District Plan:
- □ Façade rehabilitation grants and loans
- Low interest start-up business loans
- Payments in lieu of tax abatements
- Retail and restaurant entrepreneur grants and subsidies
- Business technical assistance
- Streetscape improvements including widening sidewalks where possible. undergrounding utility lines, and the incorporation of street trees and pedestrian scaled lighting where space permits.
- Explore the viability of a Community Development Corporation (CDC), a 501(c) (3) nonprofit organization to assist with commercial development, the development of affordable housing, job training, healthcare, education, and other social programs.
- In the secondary area the residential neighborhood surrounding, and generally located to the north, the City should look into focused neighborhood efforts as recommended in the One High Point Commission's Reparations and Reconciliation Report:
- Create a program to assist existing homeowners in substantially African American neighborhoods. Building on the City's experience assisting homeowners with urgent repairs and home renovations, assistance to existing homeowners could be expanded to cover more homeowners at higher household incomes than existing programs allow. This assistance can take the form of forgivable, low-interest loans and grants for home rehabilitation.





Public Review Draft February 2024

▲ The rendering illustrates infill development along Washington Street (a section from Hobson Street on the left to Becky's and Mary's on the right). that maintains the historic pattern that once existed. While many of the original buildings have been demolished, these gaps open up opportunities for new development such as the proposed Black Box Theatre which will be located on the site of the former Kilby Hotel. The Ritz Theatre remains standing in isolation and would benefit significantly from new buildings flanking either side. With increased development, demand for parking will become an issue and a large parking lot could be located behind Becky's and Mary's and provide enough space for much of

the anticipated infill development.

Mixed-use Buildings

Fronting Washington Street to recreate the historical 'main street' fabric

Streetscape Improvements

Including street trees, buried utility poles, pedestrian scaled lighting, etc.

Residential Building *Providing*

Becky's and

Iconic local

restaurant

Mary's

opportunities for residents to live within the district



Collaborate with Partners to Revitalize the Southwest Area

The introduction to the plan for the area located in the southwest quadrant of High Point states:

"The Blueprints for Southwest High Point provide a collection of transferable redevelopment strategies to create a walkable, connected, mixeduse district that embraces modern-day industry, jobs, and commerce along the Heritage Greenway. With its close proximity to Downtown, coupled with a long legacy of industry and rich history of community, Southwest High Point has the ability to become a proud example of revitalization that both preserves neighborhood character and accommodates strategic infill development. As properties are re-purposed and the lost spaces between buildings are reclaimed, public improvement and private investment can work in partnership to stitch this area of High Point back together in an orderly smart, and flexible

The southwest quadrant of High Point includes 535 acres of industrial, commercial and residential land uses that are ripe for revitalization efforts. The Blueprints plan is a high-altitude plan that recommends a path forward to ensure the adaptive reuse of land uses that are now underutilized as a result of businesses in the area either going out of business or moving out of the area.

One of the activity centers recommended in this comprehensive plan is located in the heart of the southwest quadrant – the 300 Oak Street block - and is an essential component of the overall success of the area's revitalization efforts. This area will serve as a litmus test to demonstrate what can be accomplished when the City and the SWRF collaborate - the success of this catalyst project is critical to recommended revitalization efforts outside of the downtown, specifically relative to those activity centers that require retrofitting, or redevelopment efforts. The updated development ordinance should reflect some of this area as Transitional Industrial - a place type aimed at reusing and repurposing former industrial buildings.



Blueprints for Southwest High Point





2 300 Oak
3 Main Street/GTCC

4 Southside

The southwest quadrant of High Point, NC is defined by Downtown to the north, S. Main Street to the east, W. High Avenue and the rail line to the west, and Richland Creek and W. Market Center Drive to the south. This important quadrant of the City includes 535 acres of industry, commerce, neighborhood, and the Heritage Greenway.



Implementation Timeline 2024-2035



Milestone

By 2031, 300 Oak Street has been fully redeveloped and operational as envisioned

DRAFT

Public Review Draft February 2024



Community Driven Outcomes

Downtown streets feel walkable because they not only have sidewalks but street trees, pedestrian level lighting, crosswalks, benches, trash receptacles, and other pedestrian amenities.

Storefronts outside of the Market district are active and feel alive with a mix of retail and commercial businesses.

People can be seen walking around downtown because it's a cool place to be. There are things to do and see, and people like to hang out there.

Strategic Initiatives

The home furnishings market (High Point Market) has been able to solidify itself as the mainstay of downtown and today occupies more than 180 buildings. Its biannual Market attracts more than 150,000 visitors annually. However, outside the home furnishings market, downtown has suffered from decades of disinvestment, despite several planning efforts. In recent years downtown is showing signs of a rebirth, especially in and around what is

known as the "Social District." This area includes Truist Point, which opened in 2019 as a baseball stadium but has since evolved as a multi-use stadium for baseball, soccer and other events. Congdon Yards – a multi-purpose building with flexible workspace - and Stock & Grain Food Hall and several other restaurants and bars have opened nearby. Market

rate housing and a nearby hotel is also under development. In addition, Downtown High Point a non-profit organization focused on redeveloping downtown beyond the Furniture Market – is a champion for downtown that is doing exciting things.

These are all great signs for downtown but it's just the start. There is a lot of work yet to be done to realize its full potential. It's going to take a proactive approach by City Hall and local stakeholders working together to build on recent success, leverage local assets, and a continued commitment to making downtown the vibrant activity center that people want it to be.

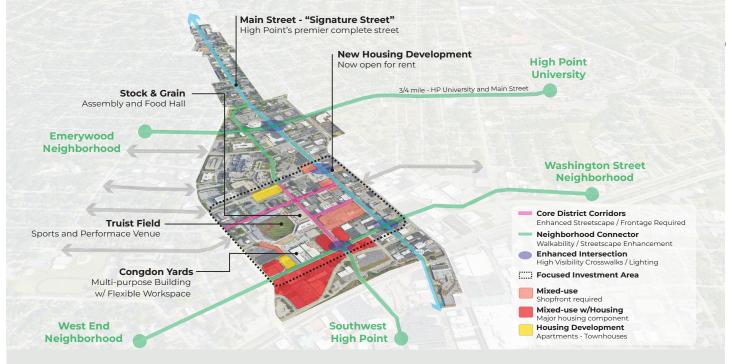


Economic Development Incentives for Downtown Housing

Connect to Core Neighborhoods with **Streetscape Improvements**

Collaboration with Local and Regional Partners

Downtown Branding



The purpose of the graphic above is to identify and emphasize the relationships between existing assets and key opportunities in the stadium vicinity and Social District. The Focus Investment Area comes from the Downtown High Point Strategic Plan and is not intended to be a rigid or legal boundary, although it could be. It's rather a compact area to focus resources to leverage and build upon the internal assets. Once the market energy is maximized within the focus investment area, it could be expanded slowly. The idea is to grow the assets and energy from the inside outward.

Focus public and private investments near the stadium area (Social District) and along the N. Main Street corridor

Momentum and energy downtown is in the vicinity of the stadium, and the Social District. It's important to build on that energy by focusing public investment to leverage and maximize private investment. A mistake many cities make is to sprinkle investments across several downtown locations rather than focusing investments near core assets and market energy, which helps to build critical mass and greatly increases chances of longterm success. Major connecting corridors including N. Main Street should be a focus.

Key objectives and policy revisions include but are not limited to:

- Create great streetscapes (e.g., buildings, parking lots, etc.) along key corridors including all of N. Main Street, Church Avenue, N. Elm Street between W. English Road and Sunset Drive and W. English Road between N. Main Street and Lindsay Street will send strong signals of a special downtown district.
- Develop N. Main Street as High Point's premier signature street to send clear signals as a major gateway to High Point.
- Create a balanced street that treats all users

- equally pedestrians, bicyclists, transit users, and motorists.
- Special attention should be made to creating a quality streetscape with street trees, pedestrian scaled lighting, and furnishings in kev locations.
- A comprehensive theme and wayfinding system, which must be coordinated with the overall downtown branding.
- Utilize incentives to encourage mixed-2007 Core City Plar use development with a strong housing component as well as housing only projects (see 1 on pg 62)
- Consider refining the Municipal Service Districts to support the new development in and around the social district.

High Point

Downtown

Mixed-Use

Area Plan

2017 Downtown

Master Plan

Mixed-Use Area

 A hop-on-hop-off downtown circulator should be considered for the downtown, specifically in the "Social District".



Implementation Timeline 2024-2040



Milestone

Budget allocation for development incentives and streetscape improvements take place annually beginning in 2024

Public Review Draft February 2024

Public Review Draft February 2024High Point 2045 Comprehensive Plan

DRAFT

OUR WAY FORWARD

Incentivize the development of housing in downtown

The High Point Market and its footprint in downtown is substantial and it remains the economic engine for High Point. However, momentum is building around entertainment and food. In the last 5 to 6 years the stadium and nearby restaurants and other food/drink businesses have transformed the area into a Social District that draws people throughout the City. However, this activity is often centered around events and nice weather making it difficult to sustain a business. For the downtown to thrive and become vibrant it needs more people living there. Some people are concerned that if more housing is built that it would be snatched up by investors associated with the High Point Market for the sole purpose of housing people visiting the Market a few weeks per year. This would do little to the day-to-day vibrancy of downtown. Nonetheless, housing is a key to success for creating a vibrant and authentic downtown.

As downtown continues to become more desirable. living in close proximity to downtown could make living in adjacent neighborhoods also more desirable. This could push up housing costs in these areas. The City should keep a close eye on this and, if needed, take steps to prevent displacement of existing residents.



High Point should consider the following incentives and policies to help kick-start downtown housing:

- Project Development Financing to be used within a project development financing district to finance the capital costs of certain public projects that enable, facilitate, or benefit the private development within the project development district. (Known as Tax Increment Financing (TIF) in most states)
- Real Property Tax Rebate Special Tax Incentive, which returns the taxes on the increase in property value to the property owner for a period after redevelopment.
- □ Up to 100% of the increase in assessed value attributable to the conversion of nonresidential property to mixed-use with a housing component.
- **Primary Residency** Consider finding a mechanism for requiring property owners that receive incentives to lease to primary residents
- Might need to include sub-leasing and shortterm rental provisions



Implementation Timeline 2026-2040



Milestone

The number of residential units has increased



Develop a master streetscape plan for the incremental improvement of downtown streets and strengthen connections to adjacent core neighborhoods

Numerous planning efforts have made

streets from the 2013 Ignite High

Point Master Plan to the 2017

recommendations for improving downtown

Downtown Multi-modal Vision Plan and the Downtown Mixed-Use Area **Plan.** As stated in previous plans and earlier in this plan, creating compact multi-modal streets is critical to the long-term success of High Point's vision, especially for downtown. Place-making is the new economic development. How a place presents itself - the feel and character - can make a difference in whether a business chooses to invest and locate in a place. Furthermore, more than ever people can choose where they live, and work, and the quality of place is a factor in determining their decision. This is especially true for young adults looking for a city that is walkable, bikeable, and drivable. The quality of streets will make a significant contribution to the sense-of-place in downtown. High Point's commitment to creating great streets will likely

Streets are going to play an important role in how downtown evolves. A master streetscape plan should consider the following:

All streets are not created equal

determine downtown's future.

- □ Create a hierarchy of streets (e.g., "A", "B" and "C") and don't compromise on the treatment of priority streets. These should be high-profile where the pedestrian experience, ground floor retail / commercial space, and fit and finish is most important (e.g. Main Street)
- Main Street must be a high-profile signature street
- □ Slow is good the idea is not to just move cars
- It's the primary street for many that visit High Point. It requires the highest fit and finish and should showcase High Point's commitment to creating great streets
- Right-sizing streets will likely require reallocating space
- □ Limit the number and width of lanes to what is necessary and reallocate space to pedestrian and bike facilities and space for trees

- Streets should include street trees, if there is
- On-street parking should be considered on all downtown streets
- Furnishings, wayfinding, and pedestrian level lighting should be included in key areas and should reflect the character of the downtown district
- Improve the walkability of streets that connect downtown to adjacent neighborhoods
- Walkability is more than a sidewalk. Buffers from vehicle traffic whether it's a tree lawn or on-street parking makes it more comfortable and safer for pedestrians. Street trees, lighting and signage all contribute to walkability.
- □ The core neighborhoods should benefit from their proximity to downtown's many offerings including employment, service, and entertainment. Just as importantly, downtown should benefit from a surrounding residential base that feels connected to downtown and spends money



Implementation Timeline 2027



Milestone

Master Streetscape Plan is completed by 2027, with annual budget allocations to start by 2028. See Implementation Table for details on pg 86

The core city area particularly along Main Street - really needs to be more walkable. Main St. is a freeway that is totally

pedestrian-unfriendly. People try to walk along main street between State st + Downtown, to enjoy the various businesses there but it is extremely unpleasant & not safe."

- Public comment from July Open House



DRAFT

Continue to collaborate with Downtown High Point, Inc., the Market Authority and other key downtown stakeholders

Everyone has a stake in downtown, with varying interests. Most successful downtowns have an organization that is comprised of local stakeholders working together and looking out for the interest of downtown as a whole - ensuring that everyone is generally rowing in the same direction. Downtown High Point, Inc. is High Point's downtown organization. The City is well represented on the Downtown High Point board and should continue to work closely with the organization. Building a successful downtown is going to take resources and will likely include a combination of public and private time and dollars. The City should look to continue assistance with financial tools such as annual contributions to the organization's budget as well as Municipal Services Districts. Streetscape improvements, wayfinding signage, and other strategic capital improvement projects should be considered. The City should also continue to collaborate with the Market Authority to maintain and improve the Market District including integrating uses that could be used year-round in appropriate locations.



Implementation Timeline 2024-2040



Milestone

Collaborative partnerships are developed (continued) and monthly engagements take place











Coordinate a branding effort for Downtown in alignment with the recommendations in the 2023 'Downtown High Point Strategic Plan'

People's perception of downtown varies greatly. One common attribute people generally associate with downtowns is tall buildings.

True in most cities, people generally agree that "downtown" is dense with tall buildings, relative to other parts of the City, and includes government offices, churches, libraries, and other civic buildings and spaces. However, where downtown begins, or ends is often up for debate. This is common and was confirmed in a recent community survey conducted by Forward High Point. Rather than trying to convince people that specific buildings or groups of buildings are within or are not within downtown it's likely better to acknowledge that downtown has a large footprint comprised of several "districts." Each district might have its own character and/or predominant uses. Branding of downtown for marketing purposes should take this into consideration – several districts but one downtown.



▲ Downtown High Point Strategic Plan (2023)



Implementation Timeline 2026



Milestone Downtown branding is complete and published by 2026

DRAFT



Community **Driven Outcomes**

A variety of housing options are available for people in all life stages and incomes.

Parks, trails, and other recreational opportunities are accessible from home and work. Walking, biking and driving are all viable options.

There are areas outside of downtown where you can live, work, and shop all in a compact walkable area.

Strategic Initiatives

Much of the growth framework as outlined in the previous section hinges on land use, quality site and building design, and the integration of both of those things with the transportation system. Updating the development ordinance is the most important initiative that must take place to have a chance of realizing the High Point 2045 vision. However, it's only of part of the equation. The City must commit to creating great streets for all users. That doesn't mean that every street needs to be everything, but it does mean that a street typology based on context and place types rather than functional class must be developed. To achieve this might require the reallocation of space from the automobile via the reduction in lane width and / or number of lanes. The streets must coordinate with the district framework and the development standards in the ordinance. This will require a strong working relationship between the City's Transportation Department and the Planning and Development Department. Together they must raise expectations and standards and decision-making bodies must hold to them.

Housing is and will likely continue to be a major focus for people across the country. However, the supply shortages we are experiencing now will likely loosen

over the next several years as interest rates stabilize and the demographic shift associated with our senior population begins to take shape. It's not the time to panic and let local homebuilders drive City housing policy. More single-unit homes in greenfield development will not solve the housing shortage. The update of the development code should be looking to preserve greenfield land and provide flexibility to build more types of housing in more districts in more walkable neighborhoods.



- Initiate a Multifaceted **Approach to Diversifying** Housing
- **Complete Streets and Transit Options**
- **Connect the City by Completing Sidewalks**
- **Develop a Greenbelt Program**

Update the Development Ordinance to reflect the comprehensive plan. provide land use flexibility, ensure quality urban design, and bring certainty to the development review process

Following the adoption of the High Point 2045 Comprehensive Plan, the City should update its development ordinance to ensure that it is consistent with the comprehensive plan. The ordinance is the primary tool to help implement the comprehensive plan and the community's vision for growth and development. The Growth Framework section in the comprehensive plan provides the legal basis for the zoning code.

More specifically, the development ordinance should include prescriptive revisions aimed at creating a high-quality urban form and accommodating growth in activity centers and along key corridors. The update should expand upon the City's existing administrative review process which allows planning staff to grant project approval without a public hearing for projects that completely comply with the development ordinance.

Items to add, address, and/or expand include but are not limited to::

- A district framework that reflects the Place Types outlined in the Growth Framework
- Expand opportunities for a variety of housing types in multiple residential and mixeduse districts. See next page on housing for additional details..
- Height bonuses and/ or other incentives for affordable housing units and open space **preservation** *Incentivize* by granting additional building height and density in exchange for building affordable housing units and/or contributing to an affordable housing or open space preservation fund.
- Development of a citywide street typology with standards for pedestrian and bicycle accommodations as well as required streetscape components
- Both the 2017 Pedestrian Plan and the 2019 Complete Streets Manual provide development ordinance recommendations that should be considered during this update.
- Frontage or building typologies that coordinate with street typology
- It might be desirable to require shopfront

buildings on streets with ground-floor retail, such as Main Street.

76

- Principle-based building form standards, such as:
- Composition with base, mid-section and crown
- Minimum and maximum height
- Entryways fronting streets with connecting sidewalks
- First floor transparency requirements
- Build-to-zones to create a consistent building street wall with exceptions for public spaces such as pocket parks, plazas and outdoors seating
- Recognition that many corner lots have two front vards
- Parking permitted in rear and side yards only for areas not designated for traditional single-family
- Parking areas broken down into smaller "blocks" or "pods" with integrated landscaping and walkways
- Pedestrian alleyways connecting streets and public spaces to parking areas
- Shared parking provisions
- Inclusion of dedicated public parks and intentional open / activity space within developments
- Master plan and phasing plans for large developments
- Consider a development code incentive for public

High Point should continue to monitor the real estate market and local development interest and adjust the development ordinance as necessary. As with a comprehensive plan, the development ordinance should be updated periodically to respond to changing marketing conditions. For example, the retail and commercial market has and will likely change considerably over the next several years. Many retailers will likely move to downsize brick and mortar stores creating vacant or underutilized space along commercial corridors. Others will continue to make significant investments in store-based fulfillment. Providing land use flexibility and managing the externalities (e.g. delivery truck traffic, reduced parking demands, etc.) associated with these changes should be proactively addressed.



Implementation Timeline 2025-2027



Development Ordinance update is complete and adopted by 2027

income areas.

Initiate a multifaceted approach to diversifying housing throughout the City

High interest rates and low supply has driven up the cost of housing across America. As mortgage rates continue to stabilize, prices are likely to follow as the inventory increases. How much is yet to be determined. What is true regardless of mortgage rates, is that housing diversity is healthy no matter what the interest rates are doing. However, it's often difficult to

expand housing diversity, especially in higher

It's often the case that residents of predominantly single-family neighborhoods fear that changes that increase housing diversity will negatively impact their property values because they fear that new residents will be lower-income. However, according to research by Brookings and others, neighborhoods with diverse housing do not have substantially lower household incomes than exclusively single-family neighborhoods. In addition, research has always shown that multi-family development, including workforce housing, does not necessarily negatively affect property values. In some cases, land values have increased due to the capitalization of new development potential.

High Point currently allows accessory-dwelling units (ADUs), which is a step in the right direction, and missing-middle housing in the Core City area. However, it will likely take progress on multiple fronts to diversify housing and expand opportunity for everyone. Efforts should be taken to ensure existing residents are not displaced as housing is directed to the downtown area and the activity centers.

ADUs, such as coach houses and in-law units, are permitted in High Point and is one way to "gently" increase and diversify housing supply - Image Source: American Planning Association







▲ House-scale missing-middle housing such as this fourplex, provides an alternative to single-family living - Image Source: AARP



Townhomes - Image Source: NAHB



Implementation Timeline 2027-2032



Milestone

Changes are included in the Development Ordinance by 2027, and incentives are in place and funded for an incentivized inclusionary housing program by 2032



Allow missing-middle housing outside of Core City

In addition to ADUs, which are permitted as an accessory unit on single-family lots in all residential districts, High Point should consider expanding opportunities for the development of duplexes, triplexes and quadplexes in residential districts throughout the City. Currently, these types of buildings are only permitted in the Core City area. At a minimum, consider duplexes in all residential districts that permit singlefamily.

Consider an inclusionary housing program.

Most of the effort to understand affordable housing in High Point has been focused on the Core City neighborhoods. However, housing affordability is important to people throughout the City. The City should look to better understand through studies and/ or working with local housing stakeholders, the local housing market. Following this effort, consideration should be given to both a voluntary and required inclusionary housing program with the goal of expanding opportunities for people of all incomes to live in geographies throughout the City.

■ Reduce or even eliminate parking requirements.

It costs more than \$5,000 to build each surface parking space and more than \$20,000 for each parking garage space. Parking is often over supplied leading to unnecessary impervious surfaces and costs and consuming land that could be used for additional housing. Allowing developers to right-size parking could lead them to build more units and repurpose underutilized buildings for housing. This could be especially helpful to stimulate neighborhood revitalization in the Core City.

Build more rental housing near transit stops.

Many people that are dependent on bus service as their primary means to get places, are also renters. Building missing middle housing and apartment buildings within walking and biking distance to major transit stops will better service High Point residents. This will likely require incentives and working closely with developers to move this forward in neighborhoods in and outside of the Core City. Expanding the geographical reach and hours for the existing transit system and/or offering micro-transit options could better serve those neighborhoods where auto ownership is low.



All of these tools must be coordinated with an update to the development ordinance and other land use and community development policies.

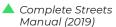
Ensure that alternative modes of transportation are included in all street and roadway projects


Second to updating the development ordinance, developing streets that prioritize the inclusion of pedestrians, bicyclists, transit users as well as motorists, is key to success in realizing the High Point 2045 vision. Using the 2019 Complete Street Manual as a guide, High Point must ensure that funding is made available for compete streets. Unfortunately, it is not uncommon for cities that have historically prioritized the car over all other transportation modes to cut funding for these users when street and roadway projects get tight. This is also true with local municipal budgets for the repair and maintenance of these facilities. This does not mean that all streets need to be everything therefore, it will be important to utilize the street typology and the local context to help prioritize the fit and finish for each street. For example, the development ordinance might require shopfront buildings signature streets, such as Main Street. The complete street treatment would likely be different than say, the treatment on Centennial Street though both streets are classified as arterials.

Local plans to consider include the 2019 Complete Street Manual and the 2017 Pedestrian Plan.









Pedestrian Plan



Develop a comprehensive sidewalk installation and replacement program

Throughout the High Point 2045 process residents stated that having the option to walk to a neighborhood park or to a friend's home a few streets away or to a store or restaurant down the street is important to them. For many of these residents it is an option because they also own or have access to a vehicle. However, according to the 2022 American Community Survey (ACS), approximately 3,000 or 7 percent of all households in High Point do not have access to a vehicle. For many of these residents it is not an option. Sidewalks are essential in meeting their daily needs whether it is to walk to the grocery store or to an appointment or to safely access the transit system to take them where they need to go. Many neighborhoods built within the last several decades include sidewalks on at least one side of the street. These tend to be in good condition. Many older neighborhoods, especially those within the core neighborhoods area, also include sidewalks but they are in poor condition and need to be replaced.

The City should create a line item in the General Fund to fully monetize this sidewalk installation and replacement program.

Developing and maintaining a comprehensive sidewalk network

has been recommended in several recent city planning initiatives including the 2017 Pedestrian Plan, 2017 Downtown Multi-modal Vision Plan, and the 2019 Complete Street Manual. These plans should be used as guiding documents.

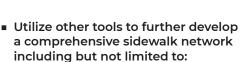


Downtown Multi-modal Vision Plan(2017)

The comprehensive sidewalk installation and replacement program should include the following

- Prepare a citywide inventory of the existing sidewalk network with a conditions assessment and identified gaps within the network
- Develop a system that scores and prioritizes sidewalk replacement and installations (separately) with consideration given to:
- Households without access to a vehicle and other socioeconomic characteristics (See **Equity Analysis in the High Point** Pedestrian Plan)
- Proximity to transit stops
- □ Funding sources (e.g. CDBG, etc.)
- Proximity to the greenway system, parks and recreation facilities, job centers and other demand categories (See Pedestrian Demand Analysis in

the **High Point Pedestrian Plan**)



- Require sidewalks along both side of the streets for all new developments or redevelopments
- · A unified circulation system should be developed for multi-building developments - between buildings, parking lots, connections to adjacent lots and public sidewalk network
- Develop a sidewalk fund and a fee-in-lieu program
- · Include criteria for evaluating a payment in lieu of construction request by the Director of Transportation
- The sidewalk fund should be structured as to fund new sidewalks on the priority list (as described above) anywhere in the city



Implementation Timeline 2025-2040



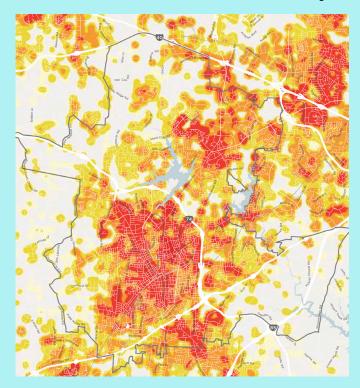
Milestone

Assessment is completed by by 2025 and program is funded annually, and operational, by 2026

of respondents feel that improving walking conditions in High Point

- Pedestrian Plan Survev

is very important.



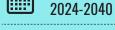


L If High Point wants to distinguish itself from neighboring cities, concentrating growth INWARD makes sense. Concentrate on being different by creating work/ live/shop spaces that are walkable and affordable"

- Public comment from July Open House









Implementation Timeline

20 miles of bike lanes added by 2030; sidewalks are included on both sides of all newly constructed and reconstructed streets; transit stops are coordinated with new development, specifically with all activity centers

DRAFT

DRAFT **Public Review Draft February 2024**



Develop a Greenbelt Program

As a means of open space preservation as outlined in the Growth Framework it is recommended that High Point collaborate with the county(s) and other local stakeholders to develop a strategy for a greenbelt beyond the City's current municipal boundary. The strategy would involve the preservation of swaths of agricultural and forest land to maintain the open or natural character and/or for future recreational uses.

■ Include a methodology for selecting vacant land to preserve as open space.

Developing a methodology for identifying vacant land to preserve and a process for acquiring the land or its development rights is a critical first step in preserving land within the existing City boundary and within the planning area. Consider the tools as outlined in the Growth Framework section of this plan and deploy as necessary.

A component of the methodology should include a detailed framework with criteria for vacant land acquisition. The following should be used as a starting point:

Location – land is located within the existing planning area or within the City's municipal boundary outside of an activity area and is facing development pressure

Availability - the property is for sale or the owner is willing to donate the property to the City or provide a conservation easement

Significance - the property is essential to the City's overall goal of trail / greenway connectivity, park expansion, or preservation of important views, or local historic, agricultural or natural heritage

Value - the property is priced below or at a market price and in line with the appraised value

■ Consider a referendum to establish a local open space bond (general obligation or GO bond) or open space sales tax dedicated to land acquisition.

This effort will benefit from the establishment of a Greenbelt Advisory Board of dedicated advocates for open space to assist with

community outreach and educational efforts to explain the importance of open space. agricultural, and forested lands. They can also lead a grassroots fundraising campaign.

Coordinate with the Piedmont Land Conservancy (PLC) to continue the use of voluntary conservation easements to preserve land from development.

Conservation easements are voluntary legal agreements that help landowners permanently protect their lands from future intensive platting and development. They maintain private ownership and offer potential estate and income tax benefits and are negotiable documents that match owners' property-use needs with long-term benefits to their community.



The Piedmont Land Conservancy protected 92-acres of rolling pastures, forested groves, and beautiful views along the Stuart & Emma Thomas Memorial Trail in the heart of Winston-Salem so that residents did not have to venture far from the City for a peaceful, pastoral experience

- Create a multi-jurisdictional task force to coordinate a regional rezoning campaign with the four surrounding counties to designate land within the Planning Area as an Agricultural/Rural District with a minimum lot size of five or ten acres.
- Coordinate with and update the Piedmont Triad Regional Council (PTRC) as the Greenbelt Program is developed.

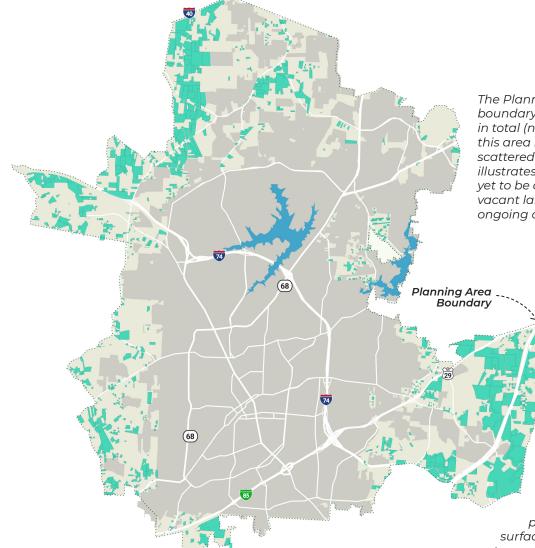


Implementation Timeline 2024-2030



Milestone

Greenbelt Advisory Board is in place by 2024 and the Greenbelt Program, with dedicated funding for open space acquisition, is operational by 2026; first land acquisition by 2027



L Status-quo is not going to elevate High Point into the competitive future, we have to grow inwards with enough open space for recreation."

- Public comment from July Open House

1 think we should focus on the improving our existing main areas (like downtown), and less about expanding outwards. We have a lot of opportunity to create a cutting edge, unique, and fashionable City."

- Public comment from July Open House

The Planning Area that surrounds the City's boundary contains approximately 20,000 acres in total (not inclusive of rights-of-way). Much of this area has existing large lot or farm housing scattered throughout the area, but this map illustrates approximately 6,000 acres that have yet to be developed - agriculture, forest, or vacant land. These lands are at risk based upon ongoing development pressures. Land designated as Agriculture, Open

> The City of High Point's Public Services Department is working to finalize an **Integrated Watershed Assessment** Framework (IWAF). The 2023 draft

Space, or Vacant

Source: Urban Footprint, CoreLogic

references the anticipated impacts of continued development in the Planning Area and suggests that ongoing growth in this area with an increase in rooftops, driveways, parking lots and other impervious

surfaces "...could lead to a degradation of the water quality conditions in the lakes if mitigation measures are not implemented in a timely manner."



DRAFT

Public Review Draft February 2024High Point 2045 Comprehensive Plan

How Should the City Address Consistency in Terms of Future Rezoning Requests?

DRAFT

Public Review Draft February 2024

What If a Proposed **Rezoning is Inconsistent** With Our Plan?

A statement that the proposed amendment is inconsistent with a plan does not preclude the governing board from adopting a rezoning. In fact, the statement approved by the governing board on plan consistency is not subject to judicial review. Plan consistency is a factor that must be explicitly considered, but it does not control the outcome of the decision. That advisory, nonbinding role of the plan is now explicitly included in the statutes.

So, in North Carolina it is substantive, rational planning and thought, rather than a formal plan document, that is required to support rezoning decisions.

David Owens

Coates' Canons NC Local Government Law

The challenges posed to Planning Departments/ Commissions and City Councils relative to rezoning requests are substantial and quite similar nationally, however, the state of North Carolina's governing statutes appear to be a bit more ambiguous than most.

Several states have attempted to address the challenge of attaching zoning decisions to the jurisdiction's planning documents (creating a 'nexus') by adopting legislation to mandate comprehensive planning, specifying plan contents and procedures for adoption, and mandating that zoning be consistent with those plans. That approach has been discussed by the North Carolina General Assembly

The state statutes clearly indicate the comprehensive plan is an advisory, non-binding document that must be considered when making a decision regarding a rezoning request but 'plan consistency' does not necessarily control the outcome of the decision. While this appears to be counterintuitive, it gives the local decision-makers the authority to exercise rational planning and thought to support rezoning decisions. It anticipates that cities will act in their own best interest and that they will follow their plan.

This comprehensive plan provides a solid decisionmaking framework that begins with an adherence to the core values and planning principles – these form the basis for all future planning decisions. Following these, the plan provides guidance at a policy level - a commitment to the priorities, and the Big Things. The plan recommends a preferred growth framework that essentially provides the specific land use planning tools to focus growth inward to activity centers, while preserving the undeveloped land that currently exists at the edge of the City's boundary. Finally, the fifteen strategic initiatives are relatively specific in nature allowing for very little uncertainty regarding direction – all of this to ensure ease of interpretation for city staff, the Planning and Zoning Commission, and the City Council.

The following approach outlines a five-step process for the Planning and Zoning Commission and City Council to review when making land use planning and rezoning decisions:



Core **Values**

Review the rezoning request and confirm that the proposed project build out adheres to the community's core values.



Planning Principles

Apply the **planning** principles to the proposed project to ensure it furthers these basic tenets of the comprehensive



Assess which **Big Thing** the proposed project will address if approved - Cultivate a Sense of Community and Unity, Strengthen the Sense of Place and Economic Vitality of Downtown, or Diversify and Integrate Housing with Other Land Uses and Transportation Options



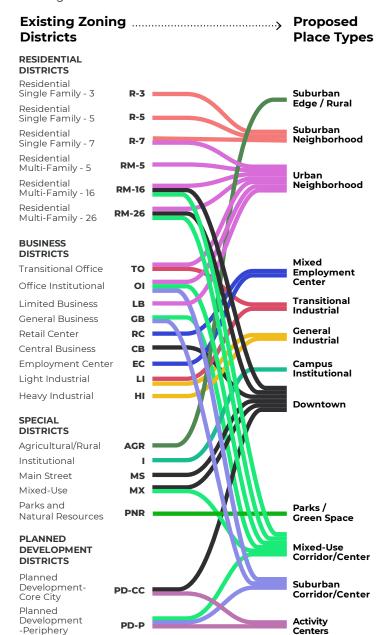
Confirm the proposed project fits into the City's recommended growth framework - specifically, does it strengthen an identified activity center or meet the definition of the **place type** indicated on the place type map?



Analyze how the proposed project specifically addresses the fifteen identified strategic initiatives in the comprehensive plan.

Translating Zoning Districts to Place Types

Translating existing zoning districts to place types does not allow for a one-for-one approach. It is typical for a few zoning districts to merge into a single place type. The following graph depicts which existing zoning districts likely fit into the new place types that are an essential component of the growth framework.





IMPLEMENTATION TIMELINES

Cultivate a Sense of Community and Unity		Timeline	Milestone ©	Page #
1	Focused Investment in the Activity Centers	2030	All Activity Centers that need a TIF or DFD or MSD designation will have it in place and development/ redevelopment projects have commenced	62
2	Fund Community Development and Housing	2025-2027	Completion of a comprehensive market study and housing plan has been completed and adopted	63
	Streamline coordination between the Community Development and Housing Department (CD&H) and the Planning and Development Department (P&D)	2025-2027	Working together on neighborhood planning initiatives	
	Increase in Community Development and Housing Department Funding for neighborhood cleanup	2025-2027	Increase annual allocation	
	Expand the Core City Homebuyer Incentive Program	2025-2027	Increase allocation and number of people served	
3	Create a Community Reinvestment Fund	2028	Community Reinvestment Fund (CRF) operational and monetized by 2028 and fund distribution has begun in 2029	64
4	Revitalize Washington Street as a Catalyst Neighborhood Center	2025 - 2030	New funding programs in place by 2025, D-UP Stem Gym and Arts Complex and Black Box Theatre are complete by 2027, and the CDC is monetized and operation by 2030	65
5	Collaborate with Partners to Revitalize the Southwest Area	2024 - 2035	By 2031, 300 Oak Street has been fully redeveloped and operational as envisioned	68

Strengthen the Sense of Place and Economic Vitality of Downtown		Timeline	Milestone	Page #
1	Geographically Focused Investment	2024- 2040	Budget allocation for development incentives and streetscape improvements take place annually beginning in 2024	70
2	Economic Development Incentives for Downtown Housing	2026 -2040 CF T 3	The number of residential units has increased	71
3	Connect to Core Neighborhoods with Streetscape Improvements	2027	Master Streetscape Plan is completed by 2027, with annual budget allocations to start by 2028	72
4	Collaboration with Local and Regional Partners	2024-2040	Collaborative partnerships are developed (continued) and monthly engagements take place	73
5	Downtown Branding	2026	Downtown branding is complete and published by 2026	74

DRAFT

Timeline Milestone Page # Diversify and Integrate Housing with Other 6 **Land Uses and Transportation Options** Development Ordinance update is **76 Update the Development** 2025-2027 complete and adopted by 2027 Ordinance **Initiate a Multifaceted** Changes are included in the 2027-2032 77 Development Ordinance by Approach to Diversifying 2027, and incentives are in place Housing and funded for an incentivized inclusionary housing program by 20 miles of bike lanes added by **Complete Streets and Transit** 2024-2040 **79** 2030; sidewalks are included on **Options** both sides of all newly constructed and reconstructed streets; transit stops are coordinated with new development, specifically with all activity centers **Connect the City by** 2025-2040 Assessment is completed by 2025 **79** and program is funded annually, **Completing Sidewalks** and operational, by 2026 **Develop a Greenbelt Program** Greenbelt Advisory Board is in 2024-2030 81 place by 2024 and the Greenbelt Program, with dedicated funding for open space acquisition, is operational by 2026; first land acquisition by 2027

IMMEDIATE NEXT STEPS 2024-2026

The first 24 months will set the stage for the remainder of the implementation process. While there are more than five steps to take during this period, the following five represent a "must-do" list of essential tasks that will initiate implementation and help to keep it on track.

~	1	The HP2045 Implementation Task Force is in place by the close of 2024	A critical first step in the implementation of the High Point 2045 will be to get the task force in place so it can begin refining timelines and coordinate roles and responsibilities.
~	2	Initiate an update to the development ordinance	Updating the City's development ordinance (or zoning code) is the most critical step to take on the path toward implementing the growth framework and the associated activity centers and other place types.
	3	A Greenbelt Advisory Board to is in place to identify vacant land and coordinate the development of the Greenbelt Program	Land will only become scarcer and more expensive, so time is of essence. Getting an advisory board in place by the end of 2024 to help develop criteria for selecting land is an important step in developing the Greenbelt Program.
✓	4	Undertake a detailed city-wide housing market analysis and plan	Understanding the housing market and creating a citywide strategy to address a mix of affordable and market-rate housing should be initiated in 2024.
	5	Continue to support market energy around the stadium and the Social District	The market energy and the momentum in the vicinity of the stadium and throughout the Social District is important to the future of downtown. Coordinating with local stakeholders should continue and the consideration of incentives and other tools should be done immediately to help keep things moving. Support for adjacent activities along Washington Street and the Southwest Area should also be in the mix.

Public Review Draft February 2024

We hear you!

As the name suggests, a Steering Committee steers the development of the comprehensive plan from start to completion. Its role is to guide the plan, provide feedback and build support for the various topics, approaches, and policies outlined in the plan. It did a wonderful job, and it shows in the words of its members. We heard you every step of the way!

The effort that was put into hearing every voice to ensure a plan that we can all get behind was remarkable. I genuinely believe that if High Point was not ready for this before we are now."

Jessica Wynn,

High Point Market Authority Steering Committee Member

L It has been a pleasure and delight to serve on this steering committee. With High Point being on the move in so many areas, I was happy to be in the room with so many thoughtful individuals who love High Point and are passionate about what's best for the city. As we roll out this plan, I am hopefully optimistic that it will be seen as just a catalyst of what is yet to come and be."

Frank K. Thomas.

Mt. Zion Baptist Church Steering Committee Member **66** HP has embraced change as the furniture industry has evolved from its inception here in HP, so now we have the opportunity as a city to embrace positive change as we evolve and adapt to the changes the growth that results from that legacy of industry."

Amanda Hufford,

Context Design Studio Steering Committee Member

This Community's and City's needs are important. We need this plan to be approved. Once approved, I feel as if that is when my job begins. My responsibility will be to talk to investors and others until the plan is complete."

Tu Sen.

98 Asian Bistro Steering Committee Member **66** High Point is at a fork in the road. does it continue to be a quiet bedroom community or become a unique location for people to work, play and stay."

Patrick Watterson.

Bethany Medical Steering Committee Member As a Steering Committee member. I've been impressed by all the public input opportunities that were provided to craft this guide for moving High Point forward. Feedback came from open houses, online surveys, 'Kitchen Table Conversations', stakeholder meetings, and steering committee members – all to get responses from a wide cross-section of people who live, work, play, and/or study in High Point."

Loren Hill.

Carolina Core Regional **Economic Development** Steering Committee Member

16 This comprehensive long-term plan will support short-term strategies that will sustain the progress High Point has experienced and move us forward through collective action and collaboration. It's a promise from this generation to the next."

Curtis Holloman.

Foundation for a Healthy High Point Steering Committee Member

As a more senior member of the community, the prospects of creating a community of connectivity and welcomeness, is extremely attractive. The proposed development/ redevelopment of High Point promotes livability in a whole new light. The roadmap presented in the 2045 Comprehensive Plan is certainly a way to create vibrant communities that are connected both economically and socially. Job well done!"

Bernita Sims

Welfare Reform Liaison Project, Inc. Steering Committee Member

66 For the first time I can remember, the City of High Point has accurately articulated our community's desire to direct resources toward existing areas of our city. What I love about this plan is that it takes advantage of existing infrastructure and creates a more compelling future for High Point."

Thomas Jarrell.

Oakdale Commercial Properties Steering Committee Member

HIGH POINT 2045 COMPREHENSIVE PLAN





FEBRUARY 2024

highpoint2045.org www.highpointnc.gov